PROJECT REPORT

TO: ENVIRONMENTAL EVALUATION

COMMITTEE

FROM: PLANNING & DEVELOPMENT SERVICES

AGENDA DATE: August 25, 2022

AGENDA TIME 1:30 PM / No. 3

CUP #22-0011 (Cultivation PROJECT TYPE: 22-0014 (Dist			
LOCATION: 2185 Sunrise	Drive,	APN:014-	041-007 and 004-000
Salton City, C	Α	PARCEL S	SIZE:(±)2.07 AC
GENERAL PLAN (existing) Urba	n (West Shores/Sal	Iton City) GENERAL	PLAN (proposed) N/A
ZONE (existing) M 1 (Light In	ndustrial)		ZONE (proposed) N/A
GENERAL PLAN FINDINGS	CONSISTENT	☐ INCONSISTENT	MAY BE/FINDINGS
PLANNING COMMISSION DEC	CISION:	HEARING DA	VTE:
	APPROVED	DENIED	OTHER
PLANNING DIRECTORS DECI-	SION:	HEARING DA	TE:
	APPROVED	DENIED	OTHER
ENVIROMENTAL EVALUATION	N COMMITTEE DEC	CISION: HEARING DA	TE: 08/25/2022
		INITIAL STUD	DY:#22-0019
☐ NEGA	TIVE DECLARATION	MITIGATED NEG. I	DECLARATION EIR
DEPARTMENTAL REPORTS /	APPROVALS:		
PUBLIC WORKS AG APCD E.H.S. FIRE / OES SHERIFF OTHER Que	NONE NONE NONE NONE NONE NONE NONE NONE		ATTACHED ATTACHED ATTACHED ATTACHED ATTACHED ATTACHED

REQUESTED ACTION:

(See Attached)

□ NEGATIVE DECLARATION□ MITIGATED NEGATIVE DECLARATION

Initial Study & Environmental Analysis
For: Initial Study #22-0019 His & Herbs, Inc.
Conditional Use Permits #22-0011, 22-0012, 22-0013, and 22-0014



Prepared By:

COUNTY OF IMPERIAL

Planning & Development Services Department

801 Main Street El Centro, CA 92243 (442) 265-1736 www.icpds.com

August 2022

TABLE OF CONTENTS

			PAGE
SE	ECTION	<u>11</u>	
l.	INTRO	DUCTION	3
Special designation of the second	T 5/65 - 2000 - 2006		
SE	CTION	<u>2</u>	
Н.		ONMENTAL CHECKLIST ONMENTAL EVALUATION COMMITTEE (EEC) DETEMINATION	8 10
	PROJE	ECT SUMMARY	11
	ENVIR	ONMENTAL ANALYSIS	13
	,	AFOTUETION	15
	1. 11.	AESTHETICS AGRICULTURE AND FOREST RESOURCES	
	III.	AIR QUALITY	
	IV.	BIOLOGICAL RESOURCES	
	V.	CULTURAL RESOURCES	
	VI.	ENERGY	
	VII.	GEOLOGY AND SOILS	
	VIII. IX.	GREENHOUSE GAS EMISSIONHAZARDS AND HAZARDS AND HAZARDUS MATERIALS	
	<i>Ι</i> Χ. Χ.	HYDROLOGY AND WATER QUALITY	
	XI.	LAND USE AND PLANNING	
	XII.	MINERAL RESOURCES	
	XIII.	NOISE	25
	XIV.	POPULATION AND HOUSING	
	XV.	PUBLIC SERVICES	
	XVI.	RECREATION	
	XVII. XVIII.	TRANSPORTATIONTRIBAL CULTURAL RESOURCES	27 29
	XVIII. XIX.	UTILITIES AND SERVICE SYSTEMS	
	XX.	WILDFIRE	21.2
SE	CTION	3	
III.		ATORY FINDINGS OF SIGNIFICANCE	33
IV.		ONS AND ORGANIZATIONS CONSULTED	34
V.		RENCES TIVE DECLARATION - COUNTY OF IMPERIAL	35 36
VI. 27	FINDIN		38
<u>S</u> E	CTION	<u>4</u>	
			parties.
VIII.		ONSE TO COMMENTS (IF ANY)	39
IX.	MITIG	ATION MONITORING & REPORTING PROGRAM (MMRP) (IF ANY)	40

INTRODUCTION

A. PURPOSE

This document is a policy-level, project level Initial Study for evaluation of potential environmental impacts resulting from the proposed four industrial cannabis activities; comprised of a virtual retail operation (adult & medicinal use non-storefront retail, with delivery), cannabis cultivation (indoor only), wholesale distributer, and manufacturing (non-volatile solvent), at 2185 Sunrise Drive, Thermal (Salton City), CA. Identified as Imperial County Assessor's Parcel Numbers (APNs) # 014-041-007-000 and 014-041-004-000. The legal description for these parcels are "Lots 9 and 12 in Block 11, of Tract 570, in an unincorporated area of the County of Imperial, State of California, as per map recorded in Book 5 page 24 of Final Maps on file in the Office of the County Recorder of Imperial County, located within the unincorporated Salton City town site of the County of Imperial, State of California.

B. CALIFORNIA ENVIRONMENTAL QUALITY ACT (CEQA) REQUIREMENTS AND THE IMPERIAL COUNTY'S GUIDELINES FOR IMPLEMENTING CEQA

As defined by Section 15063 of the State California Environmental Quality Act (CEQA) Guidelines and Section 7 of the County's "CEQA Regulations Guidelines for the Implementation of CEQA, as amended", an **Initial Study** is prepared primarily to provide the Lead Agency with information to use as the basis for determining whether an Environmental Impact Report (EIR), Negative Declaration, or Mitigated Negative Declaration would be appropriate for providing the necessary environmental documentation and clearance for any proposed project.

- According to Section 15065, an **EIR** is deemed appropriate for a particular proposal if the following conditions occur:
- The proposal has the potential to substantially degrade quality of the environment.
- The proposal has the potential to achieve short-term environmental goals to the disadvantage of long-term environmental goals.
- The proposal has possible environmental effects that are individually limited but cumulatively considerable.
- The proposal could cause direct or indirect adverse effects on human beings.

According to Section 15070(a), a Negative	Declaration is deemed	d appropriate if the proposal	would not result
in any significant effect on the environment.			

According to Section 15070(b), a **Mitigated Negative Declaration** is deemed appropriate if it is determined that though a proposal could result in a significant effect, mitigation measures are available to reduce these significant effects to insignificant levels.

This Initial Study has determined that the proposed applications will not result in any potentially significant environmental impacts and therefore, a Negative Declaration is deemed as the appropriate document to provide necessary environmental evaluations and clearance as identified hereinafter

This Initial Study and Negative Declaration are prepared in conformance with the California Environmental Quality Act of 1970, as amended (Public Resources Code, Section 21000 et. seq.); Section 15070 of the State & County of Imperial's Guidelines for Implementation of the California Environmental Quality Act of 1970 as amended (California Code of Regulations, Title 14, Chapter 3, Section 15000, et. seq.) applicable requirements of the County of Imperial; and the regulations, requirements, and procedures of any other responsible public agency or an agency with jurisdiction by law.

Pursuant to the County of Imperial <u>Guidelines for Implementing CEQA</u>, depending on the project scope, the County of Imperial Board of Supervisors, Planning Commission and/or Planning Director is designated the Lead Agency, in accordance with Section 15050 of the CEQA Guidelines. The Lead Agency is the public agency which has the principal responsibility for approving the necessary environmental clearances and analyses for any project in the County.

C. INTENDED USES OF INITIAL STUDY AND NEGATIVE DECLARATION

This Initial Study and Negative Declaration are informational documents, which are intended to inform County of Imperial decision makers, other responsible or interested agencies, and the general public of potential environmental effects of the proposed applications. The environmental review process has been established to enable public agencies to evaluate environmental consequences and to examine and implement methods of eliminating or reducing any potentially adverse impacts. While CEQA requires that consideration be given to avoiding environmental damage, the Lead Agency and other responsible public agencies must balance adverse environmental effects against other public objectives, including economic and social goals.

The Initial Study and Negative Declaration, prepared for the project will be circulated for a period of 20 days (30-days if submitted to the State Clearinghouse for a project of area-wide significance) for public and agency review and comments. At the conclusion, if comments are received, the County Planning & Development Services Department will prepare a document entitled "Responses to Comments" which will be forwarded to any commenting entity and be made part of the record within 10-days of any project consideration.

D. CONTENTS OF INITIAL STUDY & NEGATIVE DECLARATION

This Initial Study is organized to facilitate a basic understanding of the existing setting and environmental implications of the proposed applications.

SECTION 1

I. INTRODUCTION presents an introduction to the entire report. This section discusses the environmental process, scope of environmental review, and incorporation by reference documents.

SECTION 2

II. ENVIRONMENTAL CHECKLIST FORM contains the County's Environmental Checklist Form. The checklist form presents results of the environmental evaluation for the proposed applications and those issue areas that would have either a significant impact, potentially significant impact, or no impact.

PROJECT SUMMARY, LOCATION AND EVIRONMENTAL SETTINGS describes the proposed project entitlements and required applications. A description of discretionary approvals and permits required for project implementation is also included. It also identifies the location of the project and a general description of the surrounding environmental settings.

ENVIRONMENTAL ANALYSIS evaluates each response provided in the environmental checklist form. Each response checked in the checklist form is discussed and supported with sufficient data and analysis as necessary. As appropriate, each response discussion describes and identifies specific impacts anticipated with project implementation.

SECTION 3

III. MANDATORY FINDINGS presents Mandatory Findings of Significance in accordance with Section 15065 of

the CEQA Guidelines.

- IV. PERSONS AND ORGANIZATIONS CONSULTED identifies those persons consulted and involved in preparation of this Initial Study and Negative Declaration.
- V. REFERENCES lists bibliographical materials used in preparation of this document.
- VI. NEGATIVE DECLARATION COUNTY OF IMPERIAL
- VII. FINDINGS

SECTION 4

VIII. RESPONSE TO COMMENTS (IF ANY)

IX. MITIGATION MONITORING & REPORTING PROGRAM (MMRP) (IF ANY)

E. SCOPE OF ENVIRONMENTAL ANALYSIS

For evaluation of environmental impacts, each question from the Environmental Checklist Form is summarized and responses are provided according to the analysis undertaken as part of the Initial Study. Impacts and effects will be evaluated and quantified, when appropriate. To each question, there are four possible responses, including:

- 1. **No Impact:** A "No Impact" response is adequately supported if the impact simply does not apply to the proposed applications.
- 2. **Less Than Significant Impact**: The proposed applications will have the potential to impact the environment. These impacts, however, will be less than significant; no additional analysis is required.
- 3. Less Than Significant With Mitigation Incorporated: This applies where incorporation of mitigation measures has reduced an effect from "Potentially Significant Impact" to a "Less Than Significant Impact".
- 4. **Potentially Significant Impact:** The proposed applications could have impacts that are considered significant. Additional analyses and possibly an EIR could be required to identify mitigation measures that could reduce these impacts to less than significant levels.

F. POLICY-LEVEL or PROJECT LEVEL ENVIRONMENTAL ANALYSIS

This Initial Study and Negative Declaration will be conducted under a \square policy-level, \bowtie project level analysis. Regarding mitigation measures, it is not the intent of this document to "overlap" or restate conditions of approval that are commonly established for future known projects or the proposed applications. Additionally, those other standard requirements and regulations that any development must comply with, that are outside the County's jurisdiction, are also not considered mitigation measures and therefore, will not be identified in this document.

G. TIERED DOCUMENTS AND INCORPORATION BY REFERENCE

Information, findings, and conclusions contained in this document are based on incorporation by reference of tiered documentation, which are discussed in the following section.

1. Tiered Documents

As permitted in Section 15152(a) of the CEQA Guidelines, information and discussions from other documents

can be included into this document. Tiering is defined as follows:

"Tiering refers to using the analysis of general matters contained in a broader EIR (such as the one prepared for a general plan or policy statement) with later EIRs and negative declarations on narrower projects incorporating by reference the general discussions from the broader EIR; and concentrating the later EIR or negative declaration solely on the issues specific to the later project."

Tiering also allows this document to comply with Section 15152(b) of the CEQA Guidelines, which discourages redundant analyses, as follows:

"Agencies are encouraged to tier the environmental analyses which they prepare for separate but related projects including the general plans, zoning changes, and development projects. This approach can eliminate repetitive discussion of the same issues and focus the later EIR or negative declaration on the actual issues ripe for decision at each level of environmental review. Tiering is appropriate when the sequence of analysis is from an EIR prepared for a general plan, policy or program to an EIR or negative declaration for another plan, policy, or program of lesser scope, or to a site-specific EIR or negative declaration."

Further, Section 15152(d) of the CEQA Guidelines states:

"Where an EIR has been prepared and certified for a program, plan, policy, or ordinance consistent with the requirements of this section, any lead agency for a later project pursuant to or consistent with the program, plan, policy, or ordinance should limit the EIR or negative declaration on the later project to effects which:

- (1) Were not examined as significant effects on the environment in the prior EIR; or,
- (2) Are susceptible to substantial reduction or avoidance by the choice of specific revisions in the project, by the imposition of conditions, or other means."

2. Incorporation By Reference

Incorporation by reference is a procedure for reducing the size of EIRs/MND and is most appropriate for including long, descriptive, or technical materials that provide general background information, but do not contribute directly to the specific analysis of the project itself. This procedure is particularly useful when an EIR or Negative Declaration relies on a broadly-drafted EIR for its evaluation of cumulative impacts of related projects (*Las Virgenes Homeowners Federation v. County of Los Angeles* [1986, 177 Ca.3d 300]). If an EIR or Negative Declaration relies on information from a supporting study that is available to the public, the EIR or Negative Declaration cannot be deemed unsupported by evidence or analysis (*San Francisco Ecology Center v. City and County of San Francisco* [1975, 48 Ca.3d 584, 595]). This document incorporates by reference appropriate information from the "Final Environmental Impact Report and Environmental Assessment for the "County of Imperial General Plan EIR" prepared by Brian F. Mooney Associates in 1993 and updates.

When an EIR or Negative Declaration incorporates a document by reference, the incorporation must comply with Section 15150 of the CEQA Guidelines as follows:

- The incorporated document must be available to the public or be a matter of public record (CEQA Guidelines Section 15150[a]). The General Plan EIR and updates are available, along with this document, at the County of Imperial Planning & Development Services Department, 801 Main Street, El Centro, CA 92243 Ph. (442) 265-1736.
- This document must be available for inspection by the public at an office of the lead agency (CEQA Guidelines Section 15150[b]). These documents are available at the County of Imperial Planning &

Development Services Department, 801 Main Street, El Centro, CA 92243 Ph. (442) 265-1736.

- These documents must summarize the portion of the document being incorporated by reference or briefly describe information that cannot be summarized. Furthermore, these documents must describe the relationship between the incorporated information and the analysis in the tiered documents (CEQA Guidelines Section 15150[c]). As discussed above, the tiered EIRs address the entire project site and provide background and inventory information and data which apply to the project site. Incorporated information and/or data will be cited in the appropriate sections.
- The material to be incorporated in this document will include general background information (CEQA Guidelines Section 15150[f]). This has been previously discussed in this document.

Environmental Checklist

- 1. Project Title: His & Herbs, Inc., Cannabis Production Facility.
- 2. Lead Agency: Imperial County Planning & Development Services Department
- 3. Contact person and phone number: Jim Minnick, Director (442)265-1736
- Address: 801 Main Street, El Centro CA, 92243
- 5. **E-mail**: jimminnick@co.imperial.ca.us

11.

- Project location: APN 014-041-007-000 and 014-041-004-000, 2185 Sunrise Drive, Salton City, CA.
- Project sponsor's name and address: His & Herbs, Inc., 7918 El Cajon Blvd, N361, La Mesa, CA 91942
- General Plan designation: Community Area
- 9. Zoning: M-1 (Light Industrial)
- 10. **Description of project: Description of project**: The applicant proposes Conditional Use Permits #22-0011, 22-0012, 22-0013, and 22-0014 to allow the operation a Cannabis Production Facility. The Cannabis Production Facility is comprised of four industrial cannabis activities, a virtual retail operation for adult & medicinal use, with delivery (CUP #22-0013), an indoor cannabis cultivation (CUP #22-0011), a wholesale distributer (CUP #22-0014), and a non-volatile solvent manufacturing (CUP #22-0012), at 2185 Sunrise Drive, Thermal (Salton City), CA. Identified as Imperial County Assessor's Parcel Numbers (APNs) # 014-041-007-000 and 014-041-004-000. The legal description for these parcels are "Lots 9 and 12 in Block 11 of Tract 570, in an unincorporated area of the County of Imperial, State of California, as per map recorded in Book 5 page 24 of Final Maps on file in the Office of the County Recorder of Imperial County. The Permittee will construct a new 26,250 square foot building located at 2185 Sunrise Drive, Salton City, CA.

The project will be located on two parcels, with the cannabis operations at 2185 Sunrise Drive (APN# 014-041-007-000), while the parking and retention basin will be located on the lot directly behind the operation at 1385 Bel Air Avenue (APN# 014-041-004-000).

- 11. **Surrounding land uses and setting**: The project site is located west of the Salton City area. Surrounding land uses are vacant light industrial and industrial, along with open spaces, and a recreational vehicle park.
- 12. Other public agencies whose approval is required: (e.g., permits, financing approval, or participation agreement.): Planning Commission, Imperial County Air Pollution Control District, Imperial County Environmental Health Services, and Imperial County Fire Department.
- 13. Have California Native American tribes traditionally and culturally affiliated with the project area requested consultation pursuant to Public Resources Code section 21080.3.1? If so, is there a plan for consultation that includes, for example, the determination of significance of impacts to tribal cultural resources, procedures regarding confidentially, etc.?
- Note: Conducting consultation early in the CEQA process allows tribal governments, lead agencies, and project proponents to discuss the level of environmental review, identify and address potential adverse impacts to tribal cultural resources, and reduce the potential for delay and conflict in the environmental review process. (See Public Resources Code, Section 21080.3.2). Information may also be available from the California Native American Heritage Commission's Sacred Lands File per Public Resources Code, Section 5097.96 and the California Historical Resources Information System administered by the California Office of Historic Preservation. Please also note that Public Resources Code, Section 21082.3 (c) contains provisions specific to confidentiality: The AB 52 Notice of Opportunity to consult was mailed via certified mail to both the Torres Martinez and Quechan Indian Tribal Governments on May 23, 2022 for their review and comment.

ENVIRONMENTAL FACTORS POTENTIALLY AFFECTED:

	vironmental factors check a "Potentially Significant I		•	•			east one impact
	Aesthetics		Agriculture and Fores	stry Resources		Air Quality	
	Biological Resources		Cultural Resources			Energy	
	Geology /Soils		Greenhouse Gas Em	issions		Hazards & Hazardous	Materials
	Hydrology / Water Quality		Land Use / Planning			Mineral Resources	
	Noise		Population / Housing			Public Services	
	Recreation		Transportation			Tribal Cultural Resour	ces
	Utilities/Service Systems		Wildfire			Mandatory Findings of	f Significance
After R ☐ Fo DECLA	AVIRONMENTAL eview of the Initial Study, und that the proposed proposed proposed proposed proposed proposed will be prepared und that although the proposed propos	the Enroject C	vironmental Evalu	uation Comn e a significa	nittee has: nt effect on th	ne environment, a	and a <u>NEGATIVE</u>
signific	ant effect in this case beca <u>GATED NEGATIVE DECL</u>	ause re	visions in the proj	ect have bee			
	und that the proposed pr TREPORT is required.	oject M	IAY have a signi	ficant effect	on the enviror	nment, and an <u>EN</u>	NVIRONMENTAL
mitigate pursua analysi	und that the proposed ped" impact on the environant to applicable legal states as described on attached effects that remain to be	ment, b ndards ed shee	ut at least one ef , and 2) has bee ts. An ENVIRON	fect 1) has b en addresse	een adequate d by mitigatio	ly analyzed in an n measures bas	earlier document ed on the earlier
significa applica DECLA	und that although the prop ant effects (a) have been ble standards, and (b) RATION, including revisi is required.	analyz have	zed adequately in been avoided o	n an earlier or mitigated	EIR or NEGA pursuant to	TIVE DECLARATE that earlier EIF	FION pursuant to R or NEGATIVE
CALIFO	DRNIA DEPARTMENT OF	FISH	AND WILDLIFE	DE MINIMIS	IMPACT FINI	DING: Yes	☐ No
	EEC VOTES PUBLIC WORKS ENVIRONMENTAL HI OFFICE EMERGENCY APCD AG SHERIFF DEPARTME ICPDS	Y SERV			ABSENT		
Jim Mir	nick, Director of Planning	/EEC C	Chairman		ate:		

PROJECT SUMMARY

See attached Applicant's project description for additional information.

- A. Project Location: The project will be located on two parcels, with the cannabis operations at 2185 Sunrise Drive, Salton City, CA (APN# 014-041-007-000), while the parking and retention basin will be located on the lot directly behind the operation at 1385 Bel Air Avenue, Salton City, CA (APN# 014-041-004-000). Legal description for these parcels are "Lots 9 and 12 in Block 11 of Tract 570, in an unincorporated area of the County of Imperial, State of California, as per map recorded in Book 5 page 24 of Final Maps on file in the Office of the County Recorder of Imperial County..
- B. Project Summary: The applicant proposes to construct a new 26,250 square foot building located at 2185 Sunrise Drive. Conditional Use Permits #22-0011, 22-0012, 22-0013, and 22-0014 are proposed for the operation of a Cannabis Production Facility. It is comprised of four industrial cannabis activities, a virtual retail operation for adult & medicinal use, with delivery (CUP #22-0013), an indoor cannabis cultivation (CUP #22-0011), a wholesale distributer (CUP #22-0014), and a non-volatile solvent manufacturing (CUP #22-0012), at 2185 Sunrise Drive, Thermal (Salton City), CA. The operation will also have a comprehensive Security Plan and Odor Control Plan.

<u>Conditional Use Permit #22-0011</u> - proposes to operate an indoor cannabis cultivation facility. State License Level Type 3A allows for between 10,001-22,000 square feet of cannabis canopy. The cultivation activities may include propagation of mother plants, clones, vegetation, flowering, harvesting, drying, curing and secure storage. The indoor nature of the cannabis cultivation allows for a 30-50% water recycling.

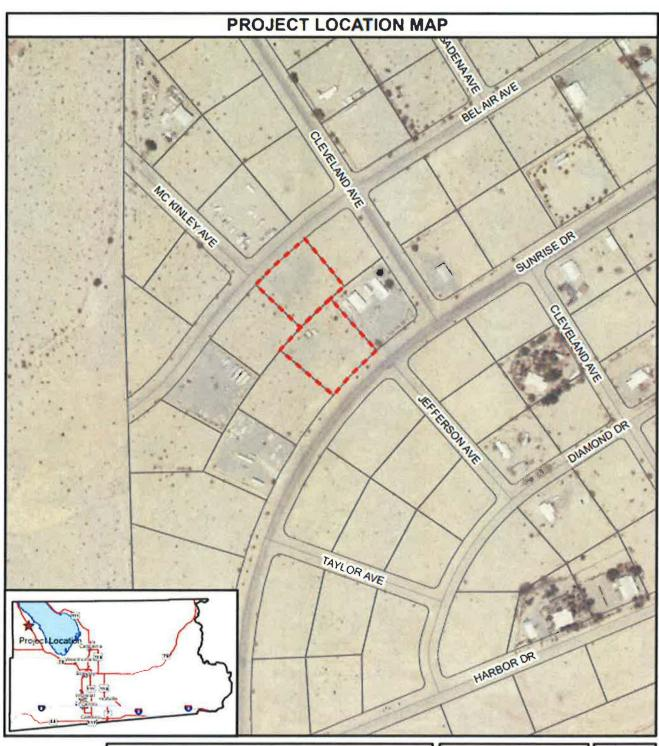
Conditional Use Permit #22-0012 - proposes to operate a non-volatile solvent manufacturing. State License Level Type 6. Manufacturing activities may include extraction and edibles production. The process will use ice, water, hear and pressure to create extracts. No chemicals, cutting agents, thickening agents, distillate, or other outside ingredients are proposed in the production process.

Conditional Use Permit #22-0013 - proposes to operate a virtual retail operation for adult & medicinal use, with delivery, State License Level Type 9. This non-storefront dispensary will deliver cannabis via nondescript vehicle from the facility to the purchaser. Orders will be process on line through a point of sale software meeting state regulations. Proof of ID is required for release of cannabis to the purchaser.

Conditional Use Permit #22-0014 - proposes to operate a wholesale distribution facility. State License Level Type 11. Cannabis and Cannabis products will be moved between cultivation, manufacturing or distribution. Wholesale distribution can include the packaging and shipping of finished cannabis products to licensed retail premises and storage facilities.

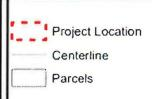
The combined cannabis operation is expecting to hire 15 employees. The hours of operation will be 8am-5pm Daily, Waste cannabis products would be recorded and disposed of in accordance with State regulations.

- C. Environmental Setting: The proposed project is located within the M-1 (Light Industrial) zone within area designated as Urban Area under the General Plan. The proposed project is allowed within the M-1 zone, with an approved conditional use permit. The applicant has submitted conditional use permits for the proposed project.
- **D. Analysis**: Initial Study #22-0019 will analysis any impacts associated with the proposed project within the M-1 zone. The proposed project site has been used as a contractor's storage yard in the past.
- **E. General Plan Consistency**: The project is located within an area designated as Urban Area according to the General Plan, and the parcel is zoned M-1 (Light Industrial).

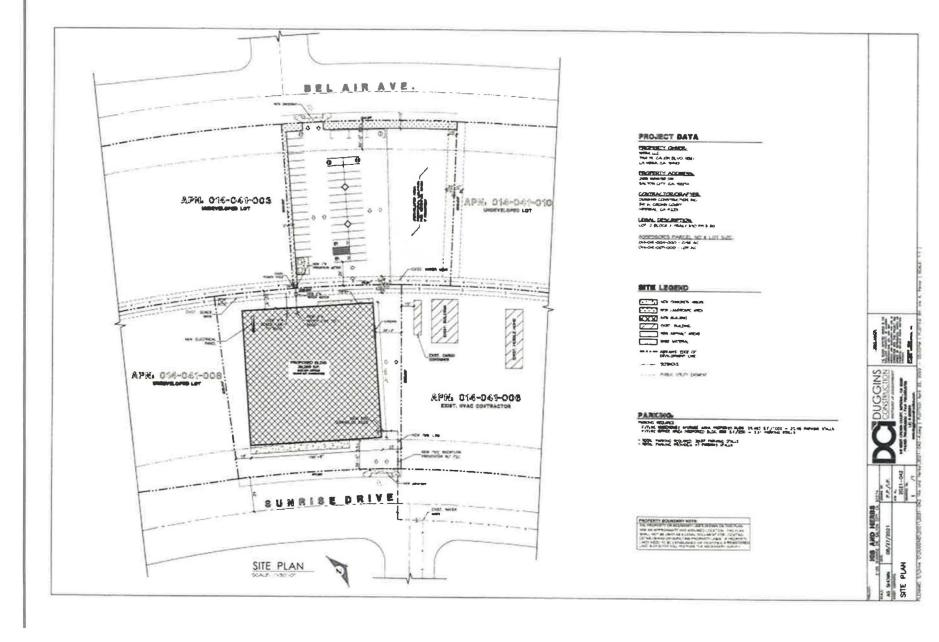


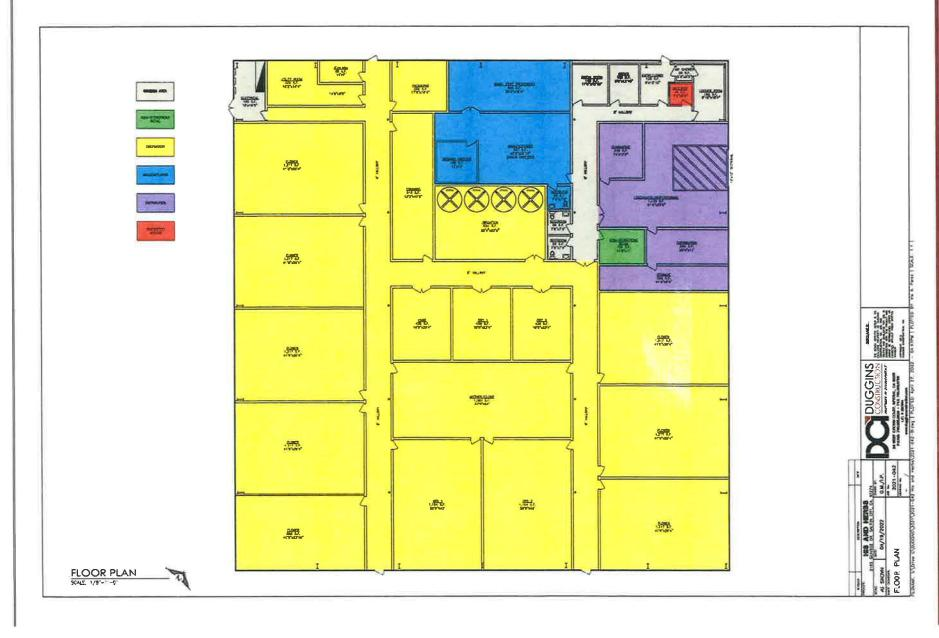


HIS AND HERBS, INC CUP #22-0011, CUP #22-0012, CUP #22-0013, CUP #22-0014 APN 014-041-007 & 004









EVALUATION OF ENVIRONMENTAL IMPACTS:

- A brief explanation is required for all answers except "No Impact" answers that are adequately supported by the information sources a lead agency cites in the parentheses following each question. A "No Impact" answer is adequately supported if the referenced information sources show that the impact simply does not apply to projects like the one involved (e.g., the project falls outside a fault rupture zone). A "No Impact" answer should be explained where it is based on project-specific factors as well as general standards (e.g., the project will not expose sensitive receptors to pollutants, based on a project-specific screening analysis).
- 2) All answers must take account of the whole action involved, including off-site as well as on-site, cumulative as well as project-level, indirect as well as direct, and construction as well as operational impacts.
- Once the lead agency has determined that a particular physical impact may occur, then the checklist answers must indicate whether the impact is potentially significant, less than significant with mitigation, or less than significant. "Potentially Significant Impact" is appropriate if there is substantial evidence that an effect may be significant. If there are one or more "Potentially Significant Impact" entries when the determination is made, an EIR is required.
- 4) "Negative Declaration: Less Than Significant With Mitigation Incorporated" applies where the incorporation of mitigation measures has reduced an effect from "Potentially Significant Impact" to a "Less Than Significant Impact." The lead agency must describe the mitigation measures, and briefly explain how they reduce the effect to a less than significant level (mitigation measures from "Earlier Analyses," as described in (5) below, may be cross-referenced).
- 5) Earlier analyses may be used where, pursuant to the tiering, program EIR, or other CEQA process, an effect has been adequately analyzed in an earlier EIR or negative declaration. Section 15063(c)(3)(D). In this case, a brief discussion should identify the following:
 - Earlier Analysis Used. Identify and state where they are available for review.
 - b) Impacts Adequately Addressed. Identify which effects from the above checklist were within the scope of and adequately analyzed in an earlier document pursuant to applicable legal standards, and state whether such effects were addressed by mitigation measures based on the earlier analysis.
 - c) Mitigation Measures. For effects that are "Less than Significant with Mitigation Measures Incorporated," describe the mitigation measures, which were incorporated or refined from the earlier document and the extent to which they address site-specific conditions for the project.
- 6) Lead agencies are encouraged to incorporate into the checklist references to information sources for potential impacts (e.g., general plans, zoning ordinances). Reference to a previously prepared or outside document should, where appropriate, include a reference to the page or pages where the statement is substantiated.
- 7) Supporting Information Sources: A source list should be attached, and other sources used or individuals contacted should be cited in the discussion.
- 8) This is only a suggested form, and lead agencies are free to use different formats; however, lead agencies should normally address the questions from this checklist that are relevant to a project's environmental effects in whatever format is selected.
- 9) The explanation of each issue should identify:
 - a) The significance criteria or threshold, if any, used to evaluate each question; and
 - b) The mitigation measure identified, if any, to reduce the impact to less than significance

		Potentially Significant Impact (PSI)	Potentially Significant Unless Mitigation Incorporated (PSUMI)	Less Than Significant Impact (LTSI)	No Impact (NI)
I. AE	ESTHETICS				
Excep	ot as provided in Public Resources Code Section 21099, would the pr	roject:			
a)	Have a substantial adverse effect on a scenic vista or scenic highway? a) The proposed project, which includes both the build parcel (the site) will be located in the western portion located within the vicinity of a scenic highway. It is not General Plan Circulation and Scenic Highways Elem California Scenic Highway Mapping System (Caltrans would be adversely affected by development of the prinstall fencing and landscaping along the frontage of the	of the Townsi designated a lent (Imperial 2016). No sco roposed proje	ite of Salton City at as a scenic highway County 2008a) no enic vistas or areas ects. Additionally, th	Sunrise Drive in the Imperi r is it identifie with high visu is proposed f	e. It is not al County ed on the ual quality facility will
	portions of existing building thereby enhancing the vexpected.				
b)	Substantially damage scenic resources, including, but not limited to trees, rock outcroppings, and historic buildings within a state scenic highway?				
	b) The proposed project is not near a state scenic hi including trees, outcropping, and historical buildings v expected.				
c)	In non-urbanized areas, substantially degrade the existing visual character or quality of public views of the site and its surrounding? (Public views are those that are experienced from publicly accessible vantage point.) If the project is in an urbanized area, would the project conflict with applicable zoning and other regulations governing scenic quality? c) The proposed project is consistent with current zon approved conditional use permit. The site is zoned for project's proposed structures are consistent with an incimpact is expected.	r industrial us	ses as is the surrou	unding proper	rties. The
d)	Create a new source of substantial light or glare which would adversely affect day or nighttime views in the area?			\boxtimes	
	 d) All on-site lighting will be required to be shielded free would continue to be zoned as M-1 (Light Industrial). 	-			osed site
11,	AGRICULTURE AND FOREST RESOURCES				
Agricu use in enviro the sta	ermining whether impacts to agricultural resources are significant altural Land Evaluation and Site Assessment Model (1997) prepared to assessing impacts on agriculture and farmland. In determining whether members are sent as a sent and agencies may refer to information compiled by ate's inventory of forest land, including the Forest and Range Assess of measurement methodology provided in Forest Protocols adopted by	by the California ther impacts to f the California D sment Project an	Department of Conserviorest resources, including pertment of Forestry and the Forest Legacy As	ation as an option ng timberland, a and Fire Protecti sessment projec	onal model to are significant on regarding ct; and forest
a)	Convert Prime Farmland, Unique Farmland, or Farmland of Statewide Importance (Farmland), as shown on the maps				\boxtimes

Potentially
Potentially Significant Less Than
Significant Unless Mitigation Significant
Impact Incorporated Impact No Impact
(PSI) (PSUMI) (LTSI) (NI)

prepared pursuant to the Farmland Mapping and Monitoring Program of the California Resources Agency, to non-agricultural use?

	agricultural use?				
	a) No Impact. The proposed project is currently zoned	for industrial	uses. The proposed	l use appear	consistent
	with general industrial type uses and would not appe	ar to further	impact this parcel of	of land. Previ	ously, the
	parcel has been impacted by industrial uses over a nu	mber of year	S.		
ы	Conflict with evicting raping for egricultural upo or a				
b)	Conflict with existing zoning for agricultural use, or a Williamson Act Contract?				\boxtimes
	b) There are no Williamson Act contract lands on this	parcel. Ther	efore, no impact is	s expected.	
	z, more are no remained restricted and on the	pa. 04.1. 1110.	o.o.o, no impuoi i	onpootou.	
c)	Conflict with existing zoning for, or cause rezoning of, forest				
,	land (as defined in Public Resources Code section 12220(g)),				
	timberland (as defined by Public Resources Code section 4526), or timberland zoned Timberland Production (as defined				\boxtimes
	by Government Code Section 51104(g))?				
	c) No Impact. The proposed project site is not zoned	for, nor does	s it contain, forest la	and or timberl	and. As
	such, the project would not impact forest or timberland		,		
d)	Result in the loss of forest land or conversion of forest land to				\bowtie
	non-forest use?				_
	d) No Impact. The proposed project site does no		y forestland and v	vould not co	nvert any
	forestlands; therefore, the project would not impact for	est lands.			
	Landau Harris Karras C. Harris Salta and C. Harris A. Harris A.				
e)	Involve other changes in the existing environment, which, due to their location or nature, could result in conversion of	_	_	_	
	Farmland, to non-agricultural use or conversion of forestland				\boxtimes
	to non-forest use?				
	e) The proposed project site is located in the Recreation	1.50	-	_	
	There are no existing forestlands on or in the imme	diate vicinity	of the project site	. Developme	ent of the
	proposed project would not result in the loss of forestla	nd or conver	sion of forestland to	non-forest u	se. There
	are adjacent industrial zoned parcels currently vacant		roposed project wo	uld appear to	have No
	Impacts on expansion or conversion of any forestland				
III AID	QUALITY				
		- 01		1 1 15 15	
	available, the significance criteria established by the applicable air of upon to the following determinations. Would the Project:	uality managen	nent district or air polluti	on control distric	t may be
a)	Conflict with or obstruct implementation of the applicable air			\boxtimes	
	quality plan?				
	a) Less Than Significant. The permittee is proposi	_	N	_	
	Sunrise Drive to handle all cannabis operations, alor	•			•
	retention area. The building space will include and o		•	,	•
	carbon control air filtration system. Areas not devoted		•	•	
	does not appear to conflict with any air quality plan				
	sensitive receptors to pollutants or create objectionab		he project will adhe	ere to the Air	District's
	Fugitive Dust Rules (Regulation VIII- Fugitive Dust Rul	es).			

		Potentially Significant Impact (PSI)	Potentially Significant Unless Mitigation Incorporated (PSUMI)	Less Than Significant Impact (LTSI)	No Impact (NI)
b)	Result in a cumulatively considerable net increase of any criteria pollutant for which the project region is non-attainment under an applicable federal or state ambient air quality standard?			\boxtimes	
	b) Less Than Significant. The proposed 26,250 s which include odor abatement, plans for cannabis parking or buildings will be landscaped. The project violate any air quality standard, nor will it expose sens The project must adhere to the Air District's Fugi Approval of the Odor Control Plan is required pursua 2022 letter and OCP White Paper.	including carbo at does not appositive receptors to titive Dust Rules	n control air filters ear to conflict with to pollutants or crea s (Regulation VIII-	. Areas not d any air quali ite objectiona Fugitive Du	levoted to ty plan or ble odors. st Rules).
c)	Expose sensitive receptors to substantial pollutants concentrations?			\boxtimes	
	c) The proposed project will be entirely enclosed insexpose sensitive receptors to substantial polluta adherence to the ICACPD requirements as shown significant.	nts concentrati	ons. Furthermore	e, with the	continued
d)	Result in other emissions (such as those leading to odors adversely affecting a substantial number of people?			\boxtimes	
	d) The proposed project will be entirely enclosed inside state and local regulations for proposed cannabis of expose sensitive receptors to substantial pollutants of to the ICACPD requirements as shown above, any in	perations on site oncentrations.	e. The proposed proposed proposed proposed proposed in the proposed propose	roject is not e	expected to adherence
IV. BIC	LOGICAL RESOURCES Would the project:				
a)	Have a substantial adverse effect, either directly or through habitat modifications, on any species identified as a candidate, sensitive, or special status species in local or regional plans, policies or regulations, or by the California Department of Fish and Wildlife or U.S. Fish and Wildlife Service?				
	a) The project site located in the western area of Salto biological resources on site. The surrounding proindustrial. The proposed project appears to have significant impacts are projected.	operties both de	eveloped and und	eveloped are	also zoneo
b)	Have a substantial adverse effect on any riparian habitat or other sensitive natural community identified in local or regional plans, policies, regulations, or by the California Department of Fish and Wildlife or U.S. Fish and Wildlife Service? b) The proposed site is vacant with no apparent bioles.	ogical resource	a on site. The sur	⊠ ounding prop	

			Potentially Significant Impact (PSI)	Potentially Significant Unless Mitigation Incorporated (PSUMI)	Less Than Significant Impact (LTSI)	No Impact (NI)
		developed and undeveloped are also zoned industrial.	Less than	significant impact	s are projec	ted.
	c)	Have a substantial adverse effect on state or federally protected wetlands (including, but not limited to, marsh, vernal pool, coastal, etc.) through direct removal, filling, hydrological interruption, or other means? c) No Impact. No wetlands or water resources are pre-	Sent on the n			⊠ to wetland
		riparian resources, or jurisdictional waters would occur	•		s, no impuoto	to wettand,
	d)	Would the project interfere substantially with the movement of any resident or migratory fish or wildlife species or with established native resident or migratory wildlife corridors, or impede the use of native wildlife nursery sites?				
		d) There are no federally protected wetlands, resident on the existing site. The proposed project will not have defined by Section 404 of the Clean Water Act (include through direct removal, filling, hydrological interruption,	ve an advers ding, but not	se effect on federal limited to, marsh, v	ly protected vernal pool, o	wetlands as coastal, etc.)
	e)	Conflict with any local policies or ordinance protecting biological resource, such as a tree preservation policy or ordinance? e) The proposed project is zoned for industrial type us policy or ordinances protecting biological resources, su no impact is expected.		-		-
	f)	Conflict with the provisions of an adopted Habitat Conservation Plan, Natural Community Conservation Plan, or other approved local, regional, or state habitat conservation plan? f) The proposed project site is not part of any a Conservation Plan or local Plans would not conflict with Natural Community Conservation Plan, or other appreherefore, no impacts are expected.	h the provision	ons of an adopted H	labitat Conse	ervation Plan
٧.	CU	LTURAL RESOURCES Would the project:				
	a)	Cause a substantial adverse change in the significance of a historical resource pursuant to §15064.5? a) The proposed project site is located within disturbed City. The project will not appear to cause a substantial a resource pursuant to §15064.5; therefore, any impact	dverse chan	ge in the significanc	e of an archa	
	b)	Cause a substantial adverse change in the significance of an archaeological resource pursuant to §15064.5? b) As mentioned under Item a) above, the proposed is I	ocated on pro	eviously disturbed la	⊠ and and it is r	☐ not likelv

		Potentially Significant U Impact (PSI)	Potentially Significant Unless Mitigation Incorporated (PSUMI)	Less Than Significant Impact (LTSI)	No Impact (NI)
	that any historical, archaeological or human remains weless than significant.	rill be discovered	. Therefore, a	ny impacts w	ould be
c)	Disturb any human remains, including those interred outside of dedicated cemeteries?				
	c) Less Than Significant. As mentioned under Item on disturbed land zoned for industrial type uses and is paleontological resource or unique geologic feature		(5)	27	
VI. <i>ENI</i>	ERGY Would the project:				
a)	Result in potentially significant environmental impact due to wasteful, inefficient, or unnecessary consumption of energy resources, during project construction or operation?			\boxtimes	
	a) The proposed cannabis operations will be located in accordance with the California Energy Commis Residential and Nonresidential Buildings and the C Part 11). The project proposes solar panel park Additionally, an energy analysis will be prepared f analysis of the project's energy consumption a regulations for reducing wasteful, inefficient, and impacts are anticipated.	ssion's 2019 Bui California Green I king shades to r for the project to and consistency	ilding Energy E Building Standar reduce the impa quantify energy with applicable	fficiency Standrds (CCR, Title act to the enew consumption plans, police	dards for e 24, and ergy grid. n. Further cies, and
b)	Conflict with or obstruct a state or local plan for renewable energy or energy efficiency? b) The proposed cannabis operations will be located in in accordance with the California Energy Commissi Residential and Nonresidential Buildings and the Califo 11) or the most current regulations. Additionally, an energy consumption. Further analysis of the Project's plans, policies, and regulations for reducing wasteful, significant impacts are anticipated.	ion's 2019 Build rnia Green Build ergy analysis will energy consum	ling Energy Effi ing Standards (⁽⁾ be prepared for ption and consi	ficiency Stand CCR, Title 24, r the Project to istency with a	dards for and Part quantify pplicable
VII. GE	OLOGY AND SOILS Would the project:				
a)	Directly or indirectly cause potential substantial adverse effects, including risk of loss, injury, or death involving:				
	a) The project as proposed does not appear to con The project may be required to perform a gradin County Public Works Department. Therefore , any	ng and drainage	plan/study acce	eptable to the	Imperial
	Rupture of a known earthquake fault, as delineated on the most recent Alquist-Priolo Earthquake Fault Zoning Map issued by the State Geologist for the area or based on other substantial evidence of a known fault? Refer to			\boxtimes	

Potentially Significant Impact (PSI) Potentially Significant Unless Mitigation Incorporated (PSUMI)

Less Than Significant Impact (LTSI)

No Impact (NI)

Division of Mines and Geology Special Publication 42?

2) The proposed project is not located in a "Special Studies Zone"; however, the site would still be a by the occurrence of seismic activity to some degree, but no more than surrounding properties and structures constructed would be built to incorporate the most stringent earthquake remeasures the same as under the adopted General Plan, taking into account the above discussibecause seismic risk is associated with occupancy of future buildings regardless of its size where require geotechnical review done on building permits. The impact would be considered lessignificant.	perties equires esistant on and ich wil
Seismic-related ground failure, including liquefaction and seiche/tsunami? 3) The proposed project is not located in a "Special Studies Zone"; however, the site could still be a by the occurrence of seismic activity to some degree, but no more than surrounding proper Additionally, Imperial County is classified as Seismic Zone 4 by the Uniform Building Code, which retain that any structures constructed would be built to incorporate the most stringent earthquake remeasures. Detailed soil investigations shall be conducted prior to issuance of the initial building to assure that the proposed building is designed to withstand potential problems related geology/soils/seismicity. Impact is considered less than significant.	perties. equires esistant permits
4) Landslides?	
Result in substantial soil erosion or the loss of topsoil? b) The project site is not located within an erosion susceptible area according to the Imperial County, S and Public Safety Element, Figure 3; therefore, less than significant impact is expected.	☐ Seismic
Be located on a geologic unit or soil that is unstable or that would become unstable as a result of the project, and potentially result in on- or off-site landslides, lateral spreading, subsidence, liquefaction or collapse?	
c) Less than Significant Impacts. The project is not expected to have a significant adverse environment impact on the existing geology and soils nor would it result in any direct geology/soils/seismicity impact on the State of California's Revised January 1, 1990, Special Studies Map, the proposed project not located in a "Special Studies Zone"; however, the site would still be affected by the occurrence of seactivity to some degree, but no more than surrounding properties. Additionally, Imperial County is class as Seismic Zone 4 by the Uniform Building Code (Sections 1626 through 1635), which requires the structures constructed would be built to incorporate the most stringent earthquake resistant measures.	pacts. ject is eismic esified et any
Be located on expansive soil, as defined in the latest Uniform Building Code, creating substantial direct or indirect risk to life	

b)

c)

d)

Significant Unless Mitigation Significant Impact Incorporated Impact No Impact (PSI) (PSUMI) (LTSI) (NI) The project may be required to perform a grading and drainage plan/study and additional construction would require geotechnical work acceptable to the Imperial County Public Works Department and California Building Code for all new construction and expansion. A less than Significant Impact is anticipated. Have soils incapable of adequately supporting the use of septic tanks or alternative waste water disposal systems \boxtimes where sewers are not available for the disposal of waste water? e) Less than Significant Impacts. The proposed project is a new building (2,625 square feet) for cannabis (Adult and Medicinal) retail sales and delivery; thus, the installation of a new septic system will be subject to review by Environmental Health, along with the compliance with the appropriate California Building Code. Directly or indirectly destroy a unique paleontological resource \boxtimes or site or unique geologic feature? n Considering that the project site was completely disturbed when previously constructed industrial uses were built, the probability of encountering an unforeseen/buried human remains is very low. Therefore, the Project is anticipated to result in no or less than significant impacts. VIII. GREENHOUSE GAS EMISSION Would the project: Generate greenhouse gas emissions, either directly or \boxtimes indirectly, that may have a significant impact on the environment? a) Less Than Significant Impacts. The applicant are proposing the operation of a Cannabis Production Facility, which will include cultivation, non-volatile manufacturing, distribution and virtual retail. The site will require and approved odor abatement plan with APCD for cannabis operations. The project does not appear to conflict with any air quality plan or violate any air quality standard, nor will it expose sensitive receptors to pollutants or create objectionable odors. As a precaution, the applicant proposes to install a new HVAC system to reduce any possible odor impacts. Grading for parking and landscaping are proposed, but appear to have a less than significant impact. The project does not appear to significantly impact greenhouse gas emissions. Conflict with an applicable plan or policy or regulation adopted \boxtimes П for the purpose of reducing the emissions of greenhouse gases? b) Less Than Significant Impacts. The proposed project will not conflict with an applicable plan, policy or regulation adopted for the purpose of reducing the emissions of greenhouse gases. The facility site was previously utilized for industrial uses. The site will require and approved odor abatement plan with APCD for cannabis operations. IX. HAZARDS AND HAZARDOUS MATERIALS Would the project: Create a significant hazard to the public or the environment a) X through the routine transport, use, or disposal of hazardous П a) Less Than Significant Impacts. The proposed project would not appear to generate any significant

Potentially

Significant

Less Than

Potentially

		Potentially Significant Impact (PSI)	Potentially Significant Unless Mitigation Incorporated (PSUMI)	Less Than Significant Impact (LTSI)	No Impact (NI)
	hazards located near or adjacent to any site that use	s hazardous m	aterials or hazardo	us waste.	
b)	Create a significant hazard to the public or the environment through reasonable foreseeable upset and accident conditions involving the release of hazardous materials into the environment?			\boxtimes	
	b) All future development shall provide proof of a h permits have been obtained for any hazardous ma projected.				
c)	Emit hazardous emissions or handle hazardous or acutely hazardous materials, substances, or waste within one-quarter mile of an existing or proposed school?				\boxtimes
	c) No Impact. The proposed project will not handle han existing or proposed school site.	nazardous mate	erials or waste withi	n a one-quar	ter mile of
d)	Be located on a site, which is included on a list of hazardous materials sites compiled pursuant to Government Code Section 65962.5 and, as a result, would it create a significant hazard to the public or the environment?				\boxtimes
	d) No Impact . The proposed project is not located of sites compiled pursuant to Government Code Section hazard to the public or environment.				
e)	For a project located within an airport land use plan or, where such a plan has not been adopted, within two miles of a public airport or public use airport, would the project result in a safety hazard or excessive noise for people residing or working in the project area?				\boxtimes
	e) No impact is expected. The project site is not wibe Normally Acceptable Uses per Table 2A of the page 2-17. The closest airport is the Salton City pr site.	Imperial County	y Airport Land Use	Compatibility	y Plan on
f)	Impair implementation of or physically interfere with an adopted emergency response plan or emergency evacuation plan?				\boxtimes
	f) The proposed project would not interfere with a evacuation plan; therefore, no impact is expected. The Fire/OES Department for emergency responses	he permittee w	vill meet any require	ements reque	
g)	Expose people or structures, either directly or indirectly, to a significant risk of loss, injury or death involving wildland fires?				\boxtimes
	g) The proposed project site is located within an ur "Unzoned" per Cal Fire Draft Fire Hazard Severity Zones it would expose people or structures, either directly or in wildland fires. No impacts are anticipated	in LRA for Imper	rial County. Therefore	e, it is not expe	cted that

		Potentially Significant Impact (PSI)	Potentially Significant Unless Mitigation Incorporated (PSUMI)	Less Than Significant Impact (LTSI)	No Impact (NI)
Х. НҮ	DROLOGY AND WATER QUALITY Would the project:				
a)	Violate any water quality standards or waste discharge requirements or otherwise substantially degrade surface or ground water quality?			\boxtimes	
	a) The project does not appear to violate any water of significant impact is anticipated.	juality standar	ds or waste dischar	rge orders. L	ess than
b)	Substantially decrease groundwater supplies or interfere substantially with groundwater recharge such that the project may impede sustainable groundwater management of the basin?				
	b) Less Than Significant Impacts. The proposed pro or interfere with groundwater recharge, as the project and wastewater services.	-	-	-	
c)	Substantially alter the existing drainage pattern of the site or area, including through the alteration of the course of a stream or river or through the addition of impervious surfaces, in a manner which would:				
	c) Future development within the proposed project water quality. Surface runoff quantities are a function that will be created by development. The project site any substantial erosion or siltation on or off site. Any approval with Public Works. Less than significant in	of the imperr will not alter t proposed gr	meable surface area the course of a stre ading will require d	a and land us am or river o	se types or create
	(i) result in substantial erosion or siltation on- or off-site;			\boxtimes	
	 i) Less than Significant Impacts. The project has impacted for a number of years. 	as been previo	ously used industria	lly and site h	as been
	 substantially increase the rate or amount of surface runoff in a manner which would result in flooding on- or offsite; 			\boxtimes	
	ii) Less than Significant Impacts. The project of amount of surface runoff resulting in flooding; the additional structures are being proposed.		•		
	 (iii) create or contribute runoff water which would exceed the capacity of existing or planned stormwater drainage systems or provide substantial additional sources of polluted runoff; or; 				
	iii) Less than Significant Impacts. The project do the project has been previously used industrially and				
	(iv) impede or redirect flood flows?			\boxtimes	

		Potentially Significant Impact (PSI)	Potentially Significant Unless Mitigation Incorporated (PSUMI)	Less Than Significant Impact (LTSI)	No Impact (NI)
	iv) Less than Significant Impacts. The Project wo project has been previously used industrially and sit	2 5			ods; the
d)	In flood hazard, tsunami, or seiche zones, risk release of pollutants due to project inundation?				\boxtimes
	d) No Impact. The project site does not appear to be le	ocated in a po	otential seiche, tsun	ami, or mudf	low zone.
e)	Conflict with or obstruct implementation of a water quality control plan or sustainable groundwater management plan?			\boxtimes	
	e) Future development within the proposed project w water quality. Surface runoff quantities are a function of will be created by development. The project site will substantial erosion or siltation on or off site. The project additional structures are anticipated. The current site structures are planned. Less than significant impact	of the imperment not alter the ejects will be has as prop	eable surface area a course of a stream using an existing boosed structure on	and land use or river or o uilding on si	types that reate any te and no
XI. <i>LA</i>	ND USE AND PLANNING Would the project:				
a)	Physically divide an established community?			\boxtimes	
	 a) The proposed project is consistent with the intent of allowed with an approved Conditional Use Permit in a less than significant impact is anticipated 				
b)	Cause a significant environmental impact due to a conflict with any land use plan, policy, or regulation adopted for the purpose of avoiding or mitigating an environmental effect?				
	b) The proposed project is consistent with the intent of Ordinance. The project is not located in or conflictonservations area or plans. The proposed project is lead will not physically divide an established commanticipated.	lict with hab ocated in the	itat conservation of Salton City area zo	or natural coned for indus	ommunity strial uses
XII. MI	NERAL RESOURCES Would the project:				
a)	Result in the loss of availability of a known mineral resource that would be of value to the region and the residents of the state?				\boxtimes
	a) The proposed project will not remove mineral resou	rces on-site; t	therefore, no impa	ct expected	
b)	Result in the loss of availability of a locally-important mineral resource recovery site delineated on a local general plan, specific plan or other land use plan?				\boxtimes
	b) The proposed project will not remove mineral resour	ces on-site: t	herefore, no impag	ct expected.	

		Potentially Significant Impact (PSI)	Potentially Significant Unless Mitigation Incorporated (PSUMI)	Less Than Significant Impact (LTSI)	No Impact (Ni)
XIII. NC	DISE Would the project result in:				
a)	Generation of a substantial temporary or permanent increase in ambient noise levels in the vicinity of the project in excess of standards established in the local general plan or noise ordinance, or applicable standards of other agencies?			\boxtimes	
	a) The proposed operation is not expected to exceed The facilities will be within a fenced and landscape significantly increase the ambient noise level in the vice	ed area, and	the proposed proje	ect is not ex	pected to
b)	Generation of excessive ground-borne vibration or ground-borne noise levels?			\boxtimes	
	b) The proposed projects are not expected to exceed a The facilities will be within a fenced and landscaped generate any excessive ground-borne vibration or noi	d area and the	e proposed activitie	es will appea	r not to
c)	For a project located within the vicinity of a private airstrip or an airport land use plan or where such a plan has not been adopted, within two miles of a public airport or public use airport, would the project expose people residing or working in the project area to excessive noise levels?				\boxtimes
	c) The proposed operation is not within the vicinity of Salton City private airstrip approximately 3.3 miles so			ne closest air t is expected	
KIV. PO	PULATION AND HOUSING Would the project:				
a)	Induce substantial unplanned population growth in an area, either directly (for example, by proposing new homes and business) or indirectly (for example, through extension of roads or other infrastructure)? a) The proposed facility does not appear to induce or indirectly; therefore, No Impact is expected.	□ substantial po _l	□ oulation growth in t	□ he area, eithe	⊠ er directly
b)	Displace substantial numbers of existing people or housing, necessitating the construction of replacement housing elsewhere?				\boxtimes
	b) The proposed expansion will not displace subsconstruction of replacement housing elsewhere; there proposed structure was used for general industrial use. No Impact is expected.	fore, no impa	ct is expected. Pre-	viously, the p	arcel and
XV.	PUBLIC SERVICES				
a)	Would the project result in substantial adverse physical impacts associated with the provision of new or physically altered governmental facilities, need for new or physically altered governmental facilities, the construction of which could cause significant environmental impacts, in order to maintain acceptable service ratios, response times or other performance objectives for any of the public services:			\boxtimes	

		Potentially Significant Impact (PSI)	Potentially Significant Unless Mitigation Incorporated (PSUMI)	Less Than Significant Impact (LTSI)	No Impact (NI)
	 The proposed project will not physically impact altered government facility for any possit Development of this vacant lot appears have a 	ble required	services for prope	•	
	Protection? a1) An approved water supply capable of supply pressure main(s) and hydrant(s) will be provided for the supply capable.			oxtimes sting of unde	 erground
	 All cannabis facilities will have an approve The facilities will have an approved auton All fire detection systems will be installed regulations. Gates and fire department accode and the facility will maintain a Knox All cannabis facilities will have an approve the current adapted fire code and regular significant. 	matic fire deter d and maintain cess will be in Box for acces red smoke rer	ction system. ned to the current a n accordance with th ss on site. moval system install	idapted fire co e current ada ed and maint	pted fire ained to
	 2) Police Protection? 2) The project site will have 24 hour security. The site CHP and sheriff's office has active patrol. The facilitie Less than significant impacts are anticipated. 				
	3) Schools?3) The project would not result in an increase in population school services. The project site is not near any school.			equire addition	⊠ onal
	4) Parks?4) The project would not result in an increase in popular for local parks. No Impact.	lation or hous	sing and would not in	ncrease dema	⊠ and/use
	5) Other Public Facilities?5) The project would not appear to put an increased fire, police, school and other governmental services. To the project would not appear to put an increased fire, police, school and other governmental services.				
XVI. RI	ECREATION				
a)	Would the project increase the use of the existing neighborhood and regional parks or other recreational facilities such that substantial physical deterioration of the facility would occur or be accelerated? a) The proposed project would not increase the use of recreational facilities; therefore, no impact is expect		neighborhood and	☐ regional parks	⊠ s or other
b)	Does the project include recreational facilities or require the construction or expansion of recreational facilities which might have an adverse effect on the environment? b) The proposed project would not appear to include therefore, no impact are expected.	☐ de or require	the construction of	 recreational	⊠ facilities;

Potentially
Potentially Significant Less Than
Significant Unless Mitigation Significant
Impact Incorporated Impact No Impact
(PSI) (PSUMI) (LTSI) (NI)

XVII.	TRANSPORTATION	Would the project:				
a)		n, ordinance or policy addressing iding transit, roadway, bicycle and				
		comply with all applicable condice, and transportation planning.				
b)	Guidelines section 15064.3	or be inconsistent with the CEQA subdivision (b)? ct would not appear to impact ar	☐ ny public trans	it, bicycle or pedes	⊠ strian facility. ⁻	☐ The parcel
	egress and may make	strial type structure on site. The improvements as requested by g and landscaping will improve	Public Works	for encroachment	to site. A ne	w parking
c)		zards due to a geometric design s or dangerous intersections) or mequipment)?			\boxtimes	
	c) The permittee is permittee in permittee is permittee in permittee is permittee in permittee i	roposing a 26,250 square feet nclude cultivation, non-volatile n parking, retention basin and	nanufacturing	, distribution and v	irtual retail. T	he project
d)	surfacing shall meet the	ea shall be hard surfaced to prov ne Department of Public Works ot (APCD). (Per Imperial County	and Fire/OE	S Standards as w	ell as those	of the Air
XVIII.	TRIBAL CULTUR	AL RESOURCES				
a)	significance of a tribal cul Resources Code Section 21 cultural landscape that is g the size and scope of the l	substantial adverse change in the tural resource, defined in Public 074 as either a site, feature, place, eographically defined in terms of andscape, sacred place or object fornia Native American tribe, and				
	Production Fa retail. on distu	gnificant impacts. The permitten icility, which will include cultivation for include cultivation problem in pacts appears to the contract of the cultivation of the c	on, non-volatil o be less tha i	e manufacturing, o	listribution an	d virtual
	of Historical Reso	or listing in the California Register burces, or in a local register of s as define in Public Resources			\boxtimes	

Impact Incorporated No Impact Impact (PSI) (PSUMI) (LTSI) (NI) Code Section 5020.1(k), or The project would not appear to cause an adverse change in the significance of a tribal cultural resource, any impacts are considered less than significant. The property site has previously been impacted by general industrial uses allowed in the current zone. AB 52 letters have been sent out to both the Torres Martinez and Quechan Tribal governments for consultations. (ii) A resource determined by the lead agency, in its discretion and supported by substantial evidence, to be significant pursuant to criteria set forth in subdivision (c) of Public Resources Code Section 5024.1. In applying the criteria set forth is X П subdivision (c) of Public Resource Code Section 5024.1, the lead agency shall consider the significance of the resource to a California Native American Tribe. (ii) The project site is zoned for light industrial uses and is used for industrial uses. The parcel is currently vacant and to date, there is no evidence of cultural resources have been seen on site. Therefore, no resources as defined in the Public Resources Code Section 5024.1 appears to be impacted. Less than significant impacts. XIX. UTILITIES AND SERVICE SYSTEMS Would the project: Require or result in the relocation or construction of new or expanded water, wastewater treatment or stormwater \Box \boxtimes drainage, electric power, natural gas, or telecommunications facilities, the construction of which could cause significant environmental effects? a) The property owners shall be required to pay all applicable development fees and improvements associated with developing their project. Based on the size of the proposed operation, i.e. the number of employees and truck/automobile drivers utilizing the project site, no additional expansion of public facilities appear necessary for the proposed structure. At time of development the project will need to connect to public utilities (CVWD and SCSD). Additionally, pursuant to the Imperial Irrigation's May 24, 2022 letter at time of development a circuit study may be required to ensure adequate electrical capacity in the area. Less than significant impacts are expected. Have sufficient water supplies available to serve the project from existing and reasonably foreseeable future development \boxtimes during normal, dry and multiple dry years? b) Based on the size of the proposed operation, i.e. the number of employees and persons at the project site, the site shall require connection to public utilities. The applicant shall be required to pay all applicable fees and improvements associated with developing their project. The level of impacts appear to a less than significant. Result in a determination by the wastewater treatment provider which serves or may serve the project that it has \boxtimes П \Box adequate capacity to serve the project's projected demand in addition to the provider's existing commitments? c) Based on the size of the proposed operation, i.e. the number of employees and persons at the project site, the site be required to connect to public utilities. The applicant shall be required to pay all applicable fees and

improvements associated with developing their project. The level of impacts appear to a less than

Potentially

Significant

Unless Mitigation

Less Than

Significant

Potentially

Significant

		Potentially Significant Impact (PSI)	Significant Unless Mitigation Incorporated (PSUMI)	Less Than Significant Impact (LTSI)	No Impac (NI)
	significant.				
d)	Generate solid waste in excess of State or local standards, or in excess of the capacity of local infrastructure, or otherwise impair the attainment of solid waste reduction goals?			\boxtimes	
	d) All proposed projects within the County shall cont by the facility. A waste management plan shall be s The level of impacts appear to be less than signif	submitted provi		_	
e)	Comply with federal, state, and local management and reduction statutes and regulations related to solid waste? e) See above Item d)			\boxtimes	
	L DFIRE ed in or near state responsibility areas or lands classified as very h	igh fire hazard se	verity zones, would the	Proiect:	
a)	Substantially impair an adopted emergency response plan or emergency evacuation plan?			🖂	
	a) The proposed project site is not located on or ne high, high or moderate fire hazard severity zones. Th City and access to proposed project via 2185 Sunrise impact is anticipated.	e project site is	s located west of th	e community	of Salton
b)	Due to slope, prevailing winds, and other factors, exacerbate wildfire risks, and thereby expose project occupants to pollutant concentrations from a wildfire or the uncontrolled spread of a wildfire? b) The proposed project site is not located or near standing or moderate fire hazard severity zones. The project Although the County has experienced damage from managed by the MJHMP, which is reviewed and updated impacts are anticipated.	ject appears to n heavy winds	be surrounded by in the past, haza	industrial related in the C	ated land. ounty are
c)	Require the installation or maintenance of associated infrastructure (such as roads, fuel breaks, emergency water sources, power lines or other utilities) that may exacerbate fire risk or that may result in temporary or ongoing impacts to the environment? c) An approved water supply capable of supplying the main(s) and hydrant(s) will be provided for the project		□ flow consisting of	⊠ underground	 pressure
	 All cannabis facilities will have an approved autom The facilities will have an approved automatic fire d All fire detection systems will be installed and main Gates and fire department access will be in according will maintain a Knox Box for access on site. All cannabis facilities will have an approved smoke adapted fire code and regulation. 	atic fire suppre letection systematained to the or rdance with the	m. current adapted fire e current adapted fi	re code and t	he facility

Potentially

		Impact (PSI)	Incorporated (PSUMI)	(LTSI)	No Impact (NI)
	 The project will be located on a parcel currently used less than significant. 	for industrial	uses. Impacts are	considere	d to be
d)	Expose people or structures to significant risks, including downslope or downstream flooding or landslides, as a result of runoff, post-fire slope instability, or drainage changes? d) The permittee is proposing a 26,250 square feet space.	Co a Cannahir	Production Excilit	⊠ , which will	include
	cultivation, non-volatile manufacturing, distribution and moderately sloped desert terrain. Impacts are consider	virtual retail	. The project is le	93.50	

Potentially

Significant

Potentially

Significant

Unless Mitigation

Less Than

Significant

Note: Authority cited: Sections 21083 and 21083.05, Public Resources Code. Reference: Section 65088.4, Gov. Code; Sections 21080(c), 21080.1, 21080.3, 21083.3, 21083.05, 21083.3, 21093, 21094, 21095, and 21151, Public Resources Code; Sundstrom v. County of Mendocino, (1988) 202 Cal. App. 3d 296; Leonoff v. Monterey Board of Supervisors, (1990) 222 Cal. App. 3d 1337; Eureka Citizens for Responsible Govt. v. City of Eureka (2007) 147 Cal. App. 4th 357; Protect the Historic Amador Waterways v. Amador Water Agency (2004) 116 Cal. App. 4th at 1109; San Franciscans Upholding the Downtown Plan v. City and County of San Francisco (2002) 102 Cal. App. 4th 656.

Revised 2009- CEQA Revised 2011- ICPDS Revised 2016 - ICPDS Revised 2017 - ICPDS Revised 2019 - ICPDS

Potentially Significant Impact (PSI) Potentially Significant Unless Mitigation Incorporated (PSUMI)

Less Than Significant Impact (LTSI)

No Impact (NI)

SECTION 3 III. MANDATORY FINDINGS OF SIGNIFICANCE

The following are Mandatory Findings of Significance in accordance with Section 15065 of the CEQA Guidelines.

a)	Does the project have the potential to substantially degrade the quality of the environment, substantially reduce the habitat of a fish or wildlife species, cause a fish or wildlife population to drop below self-sustaining levels, threaten to eliminate a plant or animal community, substantially reduce the number or restrict the range of a rare or endangered plant or animal, eliminate tribal cultural resources or eliminate important examples of the major periods of California history or prehistory?		
b)	Does the project have impacts that are individually limited, but cumulatively considerable? ("Cumulatively considerable" means that the incremental effects of a project are considerable when viewed in connection with the effects of past projects, the effects of other current projects, and the effects of probable future projects.)		
c)	Does the project have environmental effects, which will cause substantial adverse effects on human beings, either directly or indirectly?		

IV. PERSONS AND ORGANIZATIONS CONSULTED

This section identifies those persons who prepared or contributed to preparation of this document. This section is prepared in accordance with Section 15129 of the CEQA Guidelines.

A. COUNTY OF IMPERIAL

- Jim Minnick, Director of Planning & Development Services
- Michael Abraham, AICP, Assistant Director of Planning & Development Services
- David Black, Senior Planner
- Imperial County Air Pollution Control District
- Department of Public Works
- Fire Department
- Ag Commissioner
- Environmental Health Services
- Sheriff's Office

B. OTHER AGENCIES/ORGANIZATIONS

(Written or oral comments received on the checklist prior to circulation)

V. REFERENCES

- 1) "County of Imperial General Plan EIR", prepared by Brian F. Mooney & Associates in 1993; & as Amended by County in 1996, 1998, 2001, 2003, 2006 & 2008, 2015, 2016.
- 2) Bryant, William A. and Earl W. Hart. 2007. Fault-Rupture Hazard Zones in California, Alquist-Priolo Earthquake Studies Zoning Act with Index to Earthquake Fault Zones Maps, Department of Conservation, California Geological Survey, Special Publication 42.
- 3) California Department of Transportation. 2017. California Scenic Highway Mapping System. Web site available at: http://www.dot.ca.gov/hq/LandArch/16 livability/scenic highways/index.htm.
- 4) California Native Plant Society (CNPS). 2019. Inventory of Rare and Endangered Plants of California. Website available online at: http://www.rareplants.cnps.org/.
- 5) California Office of Planning and Research. 2003. General Plan Guidelines. Web site (accessed on March 2020) available at: http://opr.ca.gov/docs/General Plan Guidelines 2003.pdf.
- 6) California State Geological Survey (CGS). 2015. Regulatory Maps. Web site (accessed on March 2020) available at:
 - http://maps.conservation.ca.gov/cgs/informationwarehouse/index.html?map=regulatorymaps.
- 7) Federal Highway Administration (FHWA). 2006. Construction Noise Handbook. Web site available at: http://www.fhwa.dot.gov/environment/noise/construction_noise/handbook/.
- Federal Highway Administration (FHWA). 2011. Highway Traffic Noise: Analysis and Abatement. Web site available at:

 http://www.fhwa.dot.gov/environment/noise/regulations and guidance/analysis and abatement guidance/revguidance.pdf.
- 9) Federal Highway Administration (FHWA). 2017. California State Byways List. Web site (accessed on May 10, 2017) available at: https://www.fhwa.dot.gov/byways/states/CA.
- **10)** Imperial County. 1998. General Plan. Website available online at: http://www.icpds.com/CMS/Media/GENERAL-PLAN--(OVERVIEW).pdf.
- 11) Imperial County Planning and Development Services. 2015. Maps. Website available online at: http://www.icpds.com/?pid=577.
- 12) Imperial IRWMP. 2012. Integrated Regional Water Management Plan Groundwater Management Planning Elements Guidance Document. Website available line at: https://www.iid.com/home/showdocument?id=9546.
- **13)** National Resource Conservation Service. 2019. Web Soil Survey GIS Portal. Available online at: https://websoilsurvey.sc.egov.usda.gov/App/HomePage.htm.
- **14)** Office of the State Fire Marshall (CalFire). 2007. Fire Hazard Severity Zones Map. Website available online at: https://osfm.fire.ca.gov/divisions/wildfire-prevention-planning-engineering/wildland-hazardsbuilding-codes/fire-hazard-severity-zones-maps/.
- 15) United States Fish and Wildlife Service. 2019. Information for Planning and Consultation (IPaC). Website available online at: https://ecos.fws.gov/ipac/.
- **16)** United States Fish and Wildlife Service. 2019. National Wetlands Inventory Wetlands Mapper. Website available online at: https://www.fws.gov/wetlands/data/Mapper.html.
- 17) United States Geological Survey (USGS). 1990. The San Andreas Fault System, California, Robert E. Wallace, editor, U.S. Geological Survey Professional Paper 1515.
- 18) Imperial Irrigation District Letter 5/25/22
- 19) Imperial County Air Pollution Control District letter 6/14/22

20) NEGATIVE DECLARATION - County of Imperial

The following Negative Declaration is being circulated for public review in accordance with the California Environmental Quality Act Section 21091 and 21092 of the Public Resources Code.

Project Name: His & Herbs, Inc. Cannabis Production Facility, Conditional Use Permits CUP #22-0011, 22-0012, 22-0013, and 22-0014

Project Applicant: His & Herbs, Inc., 7918 El Cajon Blvd, N361, La Mesa, CA 91942

Project Location: 2185 Sunrise Drive, Salton City, CA (Thermal zip code 92274)

Description of Project:

The applicant proposes to construct a new 26,250 square foot building located at 2185 Sunrise Drive. Conditional Use Permits #22-0011, 22-0012, 22-0013, and 22-0014 are proposed for the operation of a Cannabis Production Facility. It is comprised of four industrial cannabis activities, a virtual retail operation for adult & medicinal use, with delivery (CUP #22-0013), an indoor cannabis cultivation (CUP #22-0011), a wholesale distributer (CUP #22-0014), and a non-volatile solvent manufacturing (CUP #22-0012), at 2185 Sunrise Drive, Thermal (Salton City), CA. The operation will also have a comprehensive Security Plan and Odor Control Plan.

<u>Conditional Use Permit #22-0011</u> - proposes to operate an indoor cannabis cultivation facility. State License Level Type 3A allows for between 10,001-22,000 square feet of cannabis canopy. The cultivation activities may include propagation of mother plants, clones, vegetation, flowering, harvesting, drying, curing and secure storage. The indoor nature of the cannabis cultivation allows for a 30-50% water recycling.

Conditional Use Permit #22-0012 - proposes to operate a non-volatile solvent manufacturing. State License Level Type 6. Manufacturing activities may include extraction and edibles production. The process will use ice, water, hear and pressure to create extracts. No chemicals, cutting agents, thickening agents, distillate, or other outside ingredients are proposed in the production process.

Conditional Use Permit #22-0013 - proposes to operate a virtual retail operation for adult & medicinal use, with delivery, State License Level Type 9. This non-storefront dispensary will deliver cannabis via nondescript vehicle from the facility to the purchaser. Orders will be process on line through a point of sale software meeting state regulations. Proof of ID is required for release of cannabis to the purchaser.

<u>Conditional Use Permit #22-0014</u> - proposes to operate a wholesale distribution facility. State License Level Type 11. Cannabis and Cannabis products will be moved between cultivation, manufacturing or distribution. Wholesale distribution can include the packaging and shipping of finished cannabis products to licensed retail premises and storage facilities.

The combined cannabis operation is expecting to hire 15 employees. The hours of operation will be 8am-5pm Daily, Waste cannabis products would be recorded and disposed of in accordance with State regulations.

VI.	. FIN	NDINGS	
determ	nine if the	se that the County of Imperial, acting as the lead agency, has conducted an Initial Study to e project may have a significant effect on the environmental and is proposing this Negative sed upon the following findings:	
	The Initial Study shows that there is no substantial evidence that the project may have a significant effect or the environment and a NEGATIVE DECLARATION will be prepared.		
		The Initial Study identifies potentially significant effects but:	
	(1)	Proposals made or agreed to by the applicant before this proposed Mitigated Negative Declaration was released for public review would avoid the effects or mitigate the effects to a point where clearly no significant effects would occur.	
	(2)	There is no substantial evidence before the agency that the project may have a significant effect or the environment.	
	(3)	Mitigation measures are required to ensure all potentially significant impacts are reduced to levels o insignificance.	
		A NEGATIVE DECLARATION will be prepared.	
to supp availab	port this tole for rev	Negative Declaration means that an Environmental Impact Report will not be required. Reasons finding are included in the attached Initial Study. The project file and all related documents are view at the County of Imperial, Planning & Development Services Department, 801 Main Street 2243 (442) 265-1736.	
		NOTICE	
The pu	blic are i	nvited to comment on the proposed Negative Declaration during the review period.	
Date of	Determir	nation Jim Minnick, Director of Planning & Development Services	
	•	ereby acknowledges and accepts the results of the Environmental Evaluation Committee (EEC) and implement all Mitigation Measures, if applicable, as outlined in the MMRP.	

Applicant Signature

Date

SECTION 4

VIII.

RESPONSE TO COMMENTS

N/A

IX.	MITIGATION MONITORING & REPORTING PROGRAM (MMRP)
N/A	

MAIAG\S:\AllUsers\APN\014\041\007\CANNABIS\CUP22-0011-HIS & HERBS, INC\EEC\CUP22-0011 Initial Study.docx

Comments

California Department of Transportation

DISTRICT 11 4050 TAYLOR STREET, MS-240 SAN DIEGO, CA 92110 (619) 709-5152 | FAX (619) 688-4299 TTY 711 www.dot.ca.gov





August 24, 2022

11-IMP-86 PM 56.979 His and Herbs (Cannabis Production Facility) Initial Study #22-0019/Conditional Use Permit #22-0011, 12, 13, 14

Mr. Jim Minnick Planning & Development Services Director Imperial County Planning & Development Services 801 Main Street El Centro, CA 92243

Dear Mr. Minnick:

Thank you for including the California Department of Transportation (Caltrans) in the environmental review process for the Initial Study (IS) #22-0019 and Conditional Use Permit (CUP) #22-0011, 12, 13, 14 for the His and Herbs (Cannabis Production Facility) Project located near State Route 86 (SR-86). The mission of Caltrans is to provide a safe and reliable transportation network that serves all people and respects the environment. The Local Development Review Program reviews land use projects and plans to ensure consistency with our mission and state planning priorities.

Safety is one of Caltrans' strategic goals. Caltrans strives to make the year 2050 the first year without a single death or serious injury on California's roads. We are striving for more equitable outcomes for the transportation network's diverse users. To achieve these ambitious goals, we will pursue meaningful collaboration with our partners. We encourage the implementation of new technologies, innovations, and best practices that will enhance the safety on the transportation network. These pursuits are both ambitious and urgent, and their accomplishment involves a focused departure from the status quo as we continue to institutionalize safety in all our work.

Caltrans has the following comments:

Traffic Impact Study

- A Vehicle Miles of Travel (VMT) based Traffic Impact Study (TIS) may be needed for this project. Please use the California Governor's Office of Planning and Research December 2018 Technical Advisory on Evaluating Transportation Impacts in CEQA¹ guidance to identify VMT related impacts. Or please provide justification on VMT exemption.
- The TIS may also need to identify the proposed project's near-term and long-term safety or operational issues, on or adjacent to any existing or proposed State facilities.

Hauling

Caltrans has discretionary authority with respect to highways under its jurisdiction and may, upon application and if good cause appears, issue a special permit to operate or move a vehicle or combination of vehicles or special mobile equipment of a size or weight of vehicle or load exceeding the maximum limitations specified in the California Vehicle Code. The Caltrans Transportation Permits Issuance Branch is responsible for the issuance of these special transportation permits for oversize/overweight vehicles on the State Highway network. Additional information is provided online at: http://www.dot.ca.gov/trafficops/permits/index.html

Environmental

Caltrans welcomes the opportunity to be a Responsible Agency under the California Environmental Quality Act (CEQA), as we have some discretionary authority of a portion of the project that is in Caltrans' Right-of-Way (R/W) through the form of an encroachment permit process. We look forward to the coordination of our efforts to ensure that Caltrans can adopt the alternative and/or mitigation measure for our R/W. We would appreciate meeting with you to discuss the elements of the ND, or MND that Caltrans will use for our subsequent environmental compliance.

An encroachment permit will be required for any work within the Caltrans' R/W prior to construction. As part of the encroachment permit process, the applicant must provide approved final environmental documents for this project, corresponding technical studies, and necessary regulatory and resource agency permits. Specifically, CEQA determination or exemption. The supporting documents must address all environmental impacts within the Caltrans' R/W and address any impacts from avoidance and/or mitigation measures.

¹ California Governor's Office of Planning and Research (OPR) 2018. "Technical Advisory on Evaluating Transportation Impacts in CEQA." https://opr.ca.gov/ceqa/sb-743/

[&]quot;Provide a safe and reliable transportation network that serves all people and respects the environment"

Mr. Jim Minnick August 24, 2022 Page 3

We recommend that this project specifically identifies and assesses potential impacts caused by the project or impacts from mitigation efforts that occur within Caltrans' R/W that includes impacts to the natural environment, infrastructure including but not limited to highways, roadways, structures, intelligent transportation systems elements, on-ramps and off-ramps, and appurtenant features including but not limited to lighting, signage, drainage, guardrail, slopes and landscaping. Caltrans is interested in any additional mitigation measures identified for the project's draft Environmental Document.

Mitigation

Caltrans endeavors that any direct and cumulative impacts to the State Highway network be eliminated or reduced to a level of insignificance pursuant to the CEQA and National Environmental Policy Act standards.

If you have any questions or concerns, please contact Charlie Lecourtois, LDR Coordinator, at (619) 985-4766 or by e-mail sent to Charlie.Lecourtois@dot.ca.gov.

Sincerely,

Maurice A. Eaton

MAURICE EATON
Branch Chief
Local Development Review

150 SOUTH NINTH STREET EL CENTRO, CA 92243-2850



TELEPHONE: (442) 265-1800 FAX: (442) 265-1799

August 17, 2022

Jim Minnick Planning & Development Services Director 801 Main Street El Centro, CA 92243

SUBJECT:

CUP 22-0011, 22-0012, 22-0013, and 22-0014 - His & Herbs, Inc.

Dear Mr. Minnick:

The Imperial County Air Pollution Control District ("Air District") appreciates the opportunity to review and comment on Conditional Use Permits 22-0011, 22-0012, 22-0013, 22-0014 ("Project") for a new 26,250 square foot facility for a commercial cannabis operation: cultivation, manufacturing, distribution, and virtual retail sale respectively.

Imperial County ordinance 14.03.080 (F.) states that "an odor control plan providing air treatment/filtration systems to eliminate the cannabis operation detection from outside the facility shall be submitted for county of Imperial Air Pollution Control District (APCD)". The applicant does not discuss any Odor Control Plan (OCP) in any of the CUP documents. While the applicant has submitted an OCP with CCA 22 0004, 0005, 0006, and 0007, the Air District is still unclear on some of the odor control activities and equipment. The Air District has developed an OCP White Paper to assist applicants in developing an OCP that addresses the Air District's areas of concern and will be included with this letter. The Air District strongly recommends the applicant use the White Paper to develop a more robust OCP. If the applicant should have any questions with regards to developing the OCP the applicant can contact the Air District. The Air District would also like to formally request a site visit as part of the final OCP verification to be completed before a Certificate of Occupancy is provided.

The Air District would like to remind the applicant that depending on the type and size of equipment used within the facility the Air District may require a permit. In general, generators and equipment with engines greater than 50 horsepower require permits, however, the Air District recommends contacting the Engineering and Permitting Division directly for assistance with all permitting requirements.

For your convenience, the Air District's rules and regulations are available on our website at https://apcd.imperialcounty.org/rules-and-regulations/ Please feel free to call our office if you should you have any questions or concerns at (442) 265-1800.

Respectfully,

Ismael Garcia

APC Environmental Coordinator I

Via Email Reviewed by, Monica N. Soucier APC Division Manager



IMPERIAL COUNTY SHERIFF'S OFFICE RAYMOND LOERA

SHERIFF.CORONER.MARSHAL



The Imperial County Sheriff's Office (ICSO) is the chief law enforcement agency in Imperial County. The Sheriff's Office provides general law enforcement, detention and court services for the residents, business owners and visitors of Imperial County. We have a service area of approximately 4,597 square miles bordering on Mexico to the South, Riverside County to the North, San Diego County on the West, and the State of Arizona on the East. The terrain varies from 235 feet below sea level at the Salton Sea to 4,548 feet at Blue Angel Peak. In addition, the Sheriff's Office maintains substations in the surrounding areas and communities of Brawley, Palo Verde, Niland, Salton City, and Winterhaven.

The proposed project site (His & Herbs, Inc.) will be located at 2185 Sunset Drive in Salton City (Thermal), California. The Imperial County Sheriff's Office operates out of the Salton City Sub-Station, located at 2101 South Marina Drive in Salton City (Thermal), California. The area of responsibility for the Salton City Sub-Station covers roughly 500 square miles to include Salton City, Salton Sea Beach, Desert Shores and the Red Earth Casino. Four (4) Senior Deputies, four (4) Deputies and two (2) Sergeants regularly patrol the area-over the course of a week, while only two Deputies are assigned to the "beat" that the project lies within. This staffing allows the Salton City Sub-Station to provide a minimum of one (1) Senior Deputy Sheriff and one (1) Deputy Sheriff on duty 24 hours per day, 7 days per week. With the significant increase in housing development, primarily on the east side of State Route 86 and Treadwell Boulevard, ICSO has encountered a higher than average volume of property crimes (thefts, burglaries) in the rural areas. What was once vastly unpopulated is now a popular living destination due to affordable housing and the close proximity to Riverside County. This increase in population has caused an increase in crime.

This particular parcel and the surrounding area experiences severe weather to include strong winds with blowing dust and sand. The severe weather causes road closures to this parcel, and the public safety needs to access this property in all types of weather. The Sheriff's Office is in need and would request funding for a marked and equipped four-wheel drive patrol vehicle. The current cost is approximately \$80,000. This mitigation measure will be required for the Sheriff's Office to provide ongoing services. Further sought in this will be investigatory field cameras to remotely observe the area. These cameras assist in identifying and locating persons or vehicles of interest, in the event of criminal activity on, against or near the property. With the proposed site focusing on marijuana cultivation, it will be considered a prime target for thefts and burglaries. The cost for four (4) cameras is approximately \$1,800. Additionally requested are vehicle identifiers and license plate readers to be set within the main roadway leading to or from the sites as this allows tracking and pertinent evidentiary tools to successful prosecution. These cameras cost \$3,000 per year. The final tool that would greater assist full safety and security of a large area would be additional resources for our Unmanned Aircraft System program, also known as our Drone Program. Resources in equipment and upgraded software to manage oversite of given areas in remote locations would greatly advance the span of oversite ICSO is able to provide. We estimate these costs to be approximately \$20,000. The

general location of this project site has incurred a variety of thefts and burglaries of equipment and tools. This has included vehicles, off-road vehicles, power tools, building supplies, residential appliances, and other miscellaneous privately owned property. Prior to the legalization of recreational marijuana, the Imperial County Sheriff's Office investigated a homicide of a Salton City resident that was illegally cultivating marijuana at a residence. The resident was the victim of a robbery for the illegally grown marijuana. In the process of the robbery, the resident was murdered. Over the past 6 months alone, the area has sustained over 43 reported burglaries and 11 theft cases. Patrol and investigatory hours spent to conduct safety checks, take reports, and operate details because of monitoring such activity is extensive in labor and equipment necessary. The project description details the security efforts that will be implemented, however, private security will not have peace officer authority and the Imperial County Sheriff's Office will be the investigating and arresting agency for any criminal activity. Furthermore, the project description calls for remote viewing of surveillance cameras and alarm systems. This will increase the call volume for the Imperial County Sheriff's Office due to the nature of the business, the amount of vehicle and pedestrian activity and the 24-hours a day, seven days a week security plan.

The Imperial County Sheriff's Office is seeking for funding for the above-mentioned equipment and materials for ongoing patrol and safety of the project location. Furthermore, an adoption of recommendations C & D.

C. that the County of Imperial require His & Herbs, Inc., to enter into a specific cost reimbursement agreement for direct police and fire protection services whereas for each call made to the project site for such public safety services that the project is responsible for reimbursing the County of Imperial. Such agreement can be created using a "Contract Cities Service Rate" for both police (Sheriff) and fire protection services.

D. that the County of Imperial require His & Herbs, Inc., to enter into a specific cost reimbursement agreement for direct judicial and prosecutor services whereas if a person(s) are tried in a court of law for potential crimes at the project site, that the project itself is required to reimburse the County for such costs

ICSO feels that this project would create a significant impact and have a cumulatively considerable effect on our Salton City Sub-Station should similar type of calls for service arise. If there is an increase for calls for service as a result of this project and ICSO maintains its current personnel allocations, funding and equipment, service levels may drop below acceptable levels or industry standards.

ICSO presents the total costs as an upfront cost to the project. If you have any questions, please contact the Imperial County Sheriff's Office at (442)265-2001.

Sincerely,

Federico Miramontes

Tederica Nterment

Undersheriff

Cc: Raymond Loera, Sheriff

ADMINISTRATION / TRAINING

1078 Dogwood Road Heber, CA 92249

Administration

Phone: (442) 265-6000 Fax: (760) 482-2427

Training

Phone: (442) 265-6011



OPERATIONS/PREVENTION

2514 La Brucherie Road Imperial, CA 92251

Operations

Phone: (442) 265-3000 Fax: (760) 355-1482

Prevention

Phone: (442) 265-3020

August 11, 2022

RE: Conditional Use Permit #22-0011, 22-0012, 22-0013, 22-0014 2185 Sunset Drive, Salton City (Thermal), CA 92274

Imperial County Fire Department would like to thank you for the opportunity to review and comments on CUP #22-001, 22-0012, 22-0013, 22-0014 for an Commercial Cannabis operation located at 2185 Sunset Drive, Salton City CA 92274

Imperial County Fire Department has the following comments and/or requirements for Cannabis operations.

- An approved water supply capable of supplying the required fire flow as per the California Fire Code appendix B
- All cannabis facilities shall have an approved automatic fire suppression system. All fire suppression systems shall be installed and maintained to the current adapted fire code and regulations.
- All cannabis facilities shall have an approved automatic fire detection system.
 All fire detection systems will be installed and maintained to the current adapted fire code and regulations.
- All cannabis facilities shall have approved smoke removal systems installed and maintained to the current adapted fire code and regulations.
- Gates and fire department access will be in accordance with the current adapted fire code and the facility will maintain a Knox Box for access on site.
- Compliance with all required sections of the fire code.
- Further requirement shall be required for cultivation and manufacturing process.

Imperial County Fire Department reserves the right to comment and request additional requirements pertaining to this project regarding fire and life safety measures, California Building and Fire Code, and National Fire Protection Association standards at a later time as we see necessary.

If you have any questions, please contact the Imperial County Fire Prevention Bureau at 442-265-3020 or 442-265-3021.

Sincerely
Andrew Loper
Lieutenant/Fire Prevention Specialist
Imperial County Fire Department

ADMINISTRATION / TRAINING

1078 Dogwood Road Heber, CA 92249

Administration

Phone: (442) 265-6000 Fax: (760) 482-2427

Training

Phone: (442) 265-6011



OPERATIONS/PREVENTION

2514 La Brucherie Road Imperial, CA 92251

Operations

Phone: (442) 265-3000 Fax: (760) 355-1482

Prevention

Phone: (442) 265-3020

Fire Prevention Bureau

CC Robert Malek Deputy Chief/Deputy Fire Marshal Imperial County Fire Department Fire Prevention Bureau

Alfredo Estrada Jr. Fire Chief Imperial County Fire Department

Michael Abraham

From: Quechan Historic Preservation Officer < historic preservation@quechantribe.com>

Sent: Friday, August 5, 2022 8:41 AM

To: Allison Galindo

Subject: RE: CUP22-0011, CUP22-0012, CUP22-013 & CUP22-0014 Request for Comments

CAUTION: This email originated outside our organization; please use caution.

This email is to inform you that we have no comments on this project.

From: Allison Galindo [mailto:allisongalindo@co.imperial.ca.us]

Sent: Wednesday, August 03, 2022 2:04 PM

To: Alfredo Estrada Jr; Alphonso Andrade; Ana L Gomez; Andrew Loper; Belen Leon; Carlos Ortiz; Chris Hamilton; Donald Vargas; Eric Havens; H. Jill McCormick; Jeff Lamoure; Jolene Dessert; Jordan D. Joaquin; Jorge Perez; Jose Serrano; Manuel Deleon; Marcus Cuero; Margo Sanchez; Mario Salinas; Matt Dessert; Miguel Figueroa; Mitch Mansfield; Monica Soucier; Ray Loera; Robert Benavidez; Robert Malek; Robert Menvielle; Rosa Lopez; Ryan Kelley; Sandra Mendivil; Scott Sheppeard; Vanessa Ramirez; Thomas.tortez@torresmartinez-nsn.gov; Ryan Kelley **Cc:** Jim Minnick; Michael Abraham; Rosa Soto; Leslie Martinez; Maria Scoville; Aimee Trujillo; John Robb; Allison Galindo **Subject:** CUP22-0011, CUP22-0012, CUP22-013 & CUP22-0014 Request for Comments

Good Afternoon,

Please see attached Request for Comments revised packet for CUP22-0011, CUP22-0012, CUP22-013 & CUP22-0014/ APN 014-041-007/004-000

Comments are due by August 18th, 2022 at 5:00PM.

In an effort to increase the efficiency at which information is distributed and reduce paper usage, the Request for Comments packet is being sent to you via this email.

Should you have any questions, please feel free to contact Michael Abraham at (442) 265-1736, or submit your comment letters to ICPDScommentletters@co.imperial.ca.us.

Thank you,

Allison Galindo

Office Assistant III Imperial County Planning & Development Services 801 Main St. El Centro, CA 92243 (442)265-1736







May 25, 2022

Mr. Michael Abraham Assistant Director Planning & Development Services Department County of Imperial 801 Main Street El Centro, CA 92243

SUBJECT: His and Herbs, Inc. Cannabis Project; CUP22-0011 thru CUP22-014

Dear Mr. Abraham:

On May 23, 2022, the Imperial Irrigation District received from the Imperial County Planning & Development Services Department, a request for agency comments on Conditional Use Permit application nos. 22-0011 through 22-0014. The applicant, His and Herbs, Inc., proposes to establish a 26,250 sq. ft. commercial operation at 2185 Sunset Drive in Salton City, CA (APN 014-041-007-000) for the cultivation, manufacturing, distribution and virtual retail sale of cannabis.

The IID has reviewed the application and has the following comments:

- 1. To request electrical service, the applicant should be advised to contact Gabriel Ramirez, IID Customer Project Development, at (760) 339-9257 or e-mail Mr. Ramirez at gramirez@iid.com to initiate the customer service application process. In addition to submitting a formal application (available for download at the district website http://www.iid.com/home/showdocument?id=12923), the applicant will be required to submit a complete set of approved project plans by the County of Imperial (including AutoCAD files), project schedule, estimated in-service date, electrical one-line diagram, electrical loads and panel schedules, electrical panel specifications (size, voltage and location) and the applicable fees, permits, easements and environmental compliance documentation pertaining to the provision of temporary and permanent electrical service to the project. The applicants shall be responsible for all costs and mitigation measures related to providing electrical service to the project.
- 2. Electrical capacity is limited in the project area and a circuit study may be required. Any system improvements or mitigation identified in the circuit study to enable the provision of electrical service to the project shall be the financial responsibility of the applicant.
- 3. Any construction or operation on IID property or within its existing and proposed right of way or easements including but not limited to: surface improvements such as proposed new streets, driveways, parking lots, landscape; and all water, sewer, storm water, or any other above ground or underground utilities; will require an encroachment permit, or encroachment agreement (depending on the circumstances). A copy of the IID encroachment permit application and instructions for its completion are available at the website https://www.iid.com/about-iid/department-directory/real-estate. The district Real

Michael Abraham May 25, 2022 Page 2

Estate Section should be contacted at (760) 339-9239 for additional information regarding encroachment permits or agreements. No foundations or buildings will be allowed within IID's right of way.

4. Any new, relocated, modified or reconstructed IID facilities required for and by the project (which can include but is not limited to electrical utility substations, electrical transmission and distribution lines, water deliveries, canals, drains, etc.) need to be included as part of the project's CEQA and/or NEPA documentation, environmental impact analysis and mitigation. Failure to do so will result in postponement of any construction and/or modification of IID facilities until such time as the environmental documentation is amended and environmental impacts are fully analyzed. Any and all mitigation necessary as a result of the construction, relocation and/or upgrade of IID facilities is the responsibility of the project proponent.

Should you have any questions, please do not hesitate to contact me at 760-482-3609 or at dvargas@iid.com. Thank you for the opportunity to comment on this matter.

Respectfully,

Donald Vargas

Compliance Administrator II



August 4, 2022

Mr. Michael Abraham Assistant Director Planning & Development Services Department County of Imperial 801 Main Street El Centro, CA 92243

SUBJECT: His and Herbs, Inc. Cannabis Project; CUP22-0011 thru CUP22-014 (Revised

Request)

Dear Mr. Abraham:

On August 3, 2022, the Imperial Irrigation District received from the Imperial County Planning & Development Services Department, a revised request for agency comments on Conditional Use Permit application nos. 22-0011 through 22-0014. The applicant, His and Herbs, Inc., proposes to establish a 26,250 sq. ft. commercial operation at 2185 Sunset Drive in Salton City, CA (APN 014-041-007-000) for the cultivation, manufacturing, distribution and virtual retail sale of cannabis.

The IID has reviewed the documents and finds that the comments provided in the May 25, 2022 district letter (see attached letter) continue to apply.

Should you have any questions, please do not hesitate to contact me at 760-482-3609 or at dvargas@iid.com. Thank you for the opportunity to comment on this matter.

Respectfully,

Donald Vargas

Compliance Administrator II

Enrique B. Martinez – General Manager
Mike Pacheco – Manager, Water Dept.
Jamie Asbury – Manager, Energy Dept.
Constance Bergmark – Deputy Mgr. Energy Dept., Energy Business, Regulatory & Transactions Admin.
Geoffrey Holbrook, Interim General Counsel
Michael P. Kemp – Superintendent, Regulatory & Environmental Compliance
Laura Cervantes. – Supervisor, Real Estate
Jessica Humes – Environmental Project Mgr. Sr., Water Dept.

150 SOUTH NINTH STREET EL CENTRO, CA 92243-2850 AIR POLLUTION CONTROL DISTRICT

TELEPHONE: (442) 265-1800 FAX: (442) 265-1799

June 14, 2022

Jim Minnick Planning & Development Services Director 801 Main Street El Centro, CA 92243

SUBJECT:

CUP 22-0011, 22-0012, 22-0013, and 22-0014 - His & Herbs, Inc.

Dear Mr. Minnick:

The Imperial County Air Pollution Control District ("Air District") appreciates the opportunity to review and comment on Conditional Use Permits 22-0011, 22-0012, 22-0013, 22-0014 ("Project") for a new 26,250 square foot facility for a commercial cannabis operation: cultivation, manufacturing, distribution, and virtual retail sale respectively.

Imperial County ordinance 14.03.080 (F.) states that "an odor control plan providing air treatment/filtration systems to eliminate the cannabis operation detection from outside the facility shall be submitted for county of Imperial Air Pollution Control District (APCD)". The applicant does not discuss any Odor Control Plan (OCP) in any of the CUP documents. While the applicant has submitted an OCP with CCA 22 0004, 0005, 0006, and 0007, the Air District is still unclear on some of the odor control activities and equipment. The Air District has developed an OCP White Paper to assist applicants in developing an OCP that addresses the Air District's areas of concern and will be included with this letter. The Air District strongly recommends the applicant use the White Paper to develop a more robust OCP. If the applicant should have any questions with regards to developing the OCP the applicant can contact the Air District. The Air District would also like to formally request a site visit as part of the final OCP verification to be completed before a Certificate of Occupancy is provided.

The Air District would like to remind the applicant that depending on the type and size of equipment used within the facility the Air District may require a permit be obtained; in general generators and equipment with engines greater than 50 horsepower require permits, however,

the Air District recommends contacting the Engineering and Permitting Division directly for assistance with all permitting requirements.

For your convenience, the Air District's rules and regulations are available on our website at https://apcd.imperialcounty.org/rules-and-regulations/ Please feel free to call our office if you should you have any questions or concerns at (442) 265-1800.

Respectfully,

smael Garcia

APC Environmental Coordinator I

Mon ca N. Soucier

APC Division Manager



ODOR CONTROL PLAN FOR CANNABIS OPERATIONS

PURPOSE

This paper provides guidance to operators of Cannabis Facilities (cultivation, processing, and otherwise) when developing and implement an **Odor Control Plan** (OCP). The intent of an OCP is for the reduction or elimination of the discharge from any source whatsoever of such quantities of air contaminants or other material that may cause a nuisance or annoyance.¹ The pertinent information contained in an OCP is specific to your operation and should reflect the actual practices and customs of the operation.

The OCP is a living document intended for the *life of the project;* however, as operations change updates to the OCP will be necessary to maintain the reduction or elimination of the discharge of air contaminants. An initial site visit maybe necessary to confirm the elements of a draft OCP before the Air District can finalize its review. Once the OCP is finalized, additional site visits may occur to confirm project operations have not caused additional unforeseeable discharges from any source whatsoever of air contaminants or other material that cause a nuisance or annoyance.

MINIMUM REQUIRED ELEMENTS

While the details and specifications of each OCP will vary depending on the type, size, purpose and location of project operations, all OCP's must contain the following minimum elements:

- 1) The OCP must be on company letterhead, dated and signed by an authorizing agent of the facility
- 2) The OCP must indicate the version; draft vs final or revision
- 3) The OCP must contain sufficient information as to identify the legal owner by name, company name, location, headquarters etc.
- 4) The OCP must contain the identity and contact information of all responsible agents, and personnel involved in the day-to-day operations at the site.
 - This section must identify the primary contact for the implementation of the OCP, etc.

¹ Imperial County Rules and Regulations Rule 407 Nuisances, Revised 09/14/1999



ODOR CONTROL PLAN FOR CANNABIS OPERATIONS

- This section must contain a commitment to notify the Air District of any personnel changes within 48 hours of the change.
- 5) The OCP must contain a description, with drawings if appropriate or available, of the project operations and must identify the current existing sources of odor and potential reasonably foreseeable potential sources of odor. This section is specific to the functions of the facility and should reference or include documents that provide sufficient information to identify sources of odors and the mitigation measures or technologies that reduce or eliminate those sources.
 - Identify those processes that cause odors.
 - This section should describe the odor-emitting activities or processes (e.g., cultivation, drying, etc.) that take place at the facility, including the source(s) (e.g., processing of cannabinoids, etc.) of those odors, and the location(s) from where the odors originate. This is not necessarily limited to inside the facility. For instance, outside composting activities can and do produce odors
 - This section should describe the phases of the odor-emitting activities that take place at the facility (both inside and outside), and the length and frequency of those activities. For instance, cultivation may be continuous, while another activity (e.g., drying) may take place periodically for days or hours.
 - Identify the mitigation measures that will reduce or eliminate the potential existing and reasonably foreseeable odors and describe any contingency measures should primary mitigation measures fail.
 - This section should specify and describe any control technology utilized at the facility. The Air District recommends industry-specific best control technologies that achieve reductions in odor emissions, such as carbon filtration systems.
 - This section must provide assurances that all engineering controls for the identified odor sources are sufficient to mitigate odors. This section must also provide assurances that the control technology is installed correctly and properly operating. This can be accomplished by meeting any one of the below:



ODOR CONTROL PLAN FOR CANNABIS OPERATIONS

Sufficient to demonstrate mitigation of odors
 Provide documentation that attests to the effectiveness

Provide documentation that attests to the effectiveness of the technology to mitigate the identified odors. Such as a certification from professional engineers.

Provide documentation of the approval by any one of the 38 Air Districts in California of the odor control technology as a suitable technology for odor control.

Provide documentation describing the system design and the technical processes

♦ Sufficient to demonstrate technology is correctly installed and properly operating

Provide documentation of the installation, including date of installation and the location of the technology within the facility.

Provide a Maintenance Plan

The maintenance plan is critical to ensure that technology is properly maintained and serviced. A description of the maintenance activities that are to be performed, the frequency with which such activities are performed, and the role/title(s) of the personnel responsible for maintenance activities should be included here. The activities should serve to maintain the odor mitigation systems and optimize performance (e.g., the schedule for regularly changing carbon filters as recommended by best engineering control practices).

6) Contingency Measures

• This section should specify the measures the facility will implement in the event installed technology or other administrative controls fail.

7) Notice and RecordKeeping

• This section should describe all noticing measures and recordkeeping measures.



Office of the Agricultural Commissioner Sealer of Weights and Measures

Agricultural Commissioner Sealer of Weights and Measures

. Jolene Dessert

Asst. Agricultural Commissioner Asst. Sealer of Weights and Measures

Commercial Cannabis Activities Checklist

(May 9, 2018)

To Whom It May Concern:

For those that wish to obtain a license from the County of Imperial for the commercial production of Cannabis sativa, the Agricultural Commissioner's office has prepared the following checklist of potential regulatory concerns under our jurisdiction. Please review this list and consult with our office regarding those items for which a 'yes' is checked. Failure to do so may result in violations of local laws and regulations.

Description	Questions	Yes	No
Nursery Stock/Seeds - Incoming shipments of plant parts for production (including seed) typically require	Do you intend to bring plants or other propagative plant parts (excluding seeds) into Imperial County?		
inspection by this office for plant pests/diseases and will be profiled for compliance with plant quarantines.	Do you intend to bring seeds into Imperial County?		
Pesticide Use — All pesticide use is required to comply with California and Federal laws and regulations. All those that use pesticides in Imperial County for agricultural production are required to obtain an operator ID number (OIN) with our office and report pesticide usage. This OIN must be obtained prior to purchasing pesticides from a licensed pesticide dealer. Disclaimer: An OIN is not equivalent to a license to produce cannabis or a business license. The purpose is solely to come into compliance with California laws and regulations regarding pesticide use and allow for pesticide use reporting.	Do you intend to use any pesticides (including 'organic' pesticides) on your Cannabis crop?		
Weights and Measures – Any product sold by weight or measure is subject to state laws regarding that sale. Commercial weighing and measuring devices are	Do you intend to sell Cannabis products by weight over a scale?		
required to be type approved for commercial use (please call for information prior to purchasing devices), registered, inspected, and sealed by our	Do you intend to sell Cannabis products by measure other than weight (for instance volume)?		
office. Point of Sale devices or Scanners used in retail sale transactions are also required to be registered and inspected. Furthermore, packaged products sold by weight or measure are also subject to periodic	Do you intend to sell Cannabis products with a point of sale system or scanner?		
inspection by our office for compliance with state laws and regulations. https://www.cdfa.ca.gov/dms/CannabisWM.html	Do you intend to package a Cannabis product for sale by weight or measure?		



Agricultural Commissioner Sealer of Weights and Measures

Jolono Dossort

Asst. Agricultural Commissioner Asst. Sealer of Weights and Measures

October 19, 2021

Landscaper/Nursery

This letter is to remind you of the requirements you must follow for movement of plant material into Imperial County. There are many quarantines which must be observed. The most complex is for the glassy-winged sharpshooter and detailed directions for compliance follow. However, there are a few other quarantines that you should be aware of and they are listed at the end of this letter.

There is a State Interior Quarantine in place to prevent artificial movement of the glassy-winged sharpshooter (GWSS). The GWSS is a hardy insect which feeds on many common landscape plants and crops. It carries and spreads *Xylella fastidiosa*, a bacterium which is deadly to many plants. Imperial County is the only Southern California County that is not infested with the glassy-winged sharpshooter, and is designated as an enforcing county.

A summary of the quarantine requirements for entry of GWSS-host nursery stock from infested counties:

- Nursery stock must be purchased from a nursery that is under Compliance Agreement with the Agricultural Commissioner's office in that County. The plants should enter Imperial County with paperwork that includes the GWSS Compliance Agreement Number stamp, the required blue tag (see below), and Certificate of Quarantine Compliance (CQC) if applicable.
- Every shipment of nursery stock from an infested county must be accompanied by a Warning Hold for Inspection Certificate also known as a blue tag. As stated on the blue tag, this requires the receiver to hold the shipment off sale upon arrival and call our office for an inspection. It is very important that we be notified immediately upon arrival of the plant shipment. You must not commingle the new shipment with previously-released nursery stock until released by our office. Our office hours are Monday through Friday, 8:00 AM to 5:00 PM. Please call as early as possible. If you intend to bring in plants on a Saturday or Holiday, you must notify our office in advance.
- Landscapers that have their own growing ground or holding yard where they store nursery stock are required to be licensed as a nursery. Landscapers that do not hold or store that stock prior to its delivery to the planting site do not need a license.
- All landscapers must comply with the requirements listed above for every shipment brought into the County. You also must hold the stock at its destination (preferably away from other plants) and call our office for an inspection you may not plant any of the nursery stock until the plants have been inspected and released by our office. If you are buying and transporting nursery stock into Imperial County, it is your responsibility to obtain the required documents from the origin nursery and call for the inspection upon arrival.
- For every shipment, you must have a proof of ownership document for the nursery stock.

Penalties for failure to comply with the quarantine requirements listed above:

Any violation of quarantine requirements is an infraction punishable by a fine of \$1,000 for the first offense. For
a second or subsequent offense within three years, the violation is punishable as a misdemeanor (Food and Ag
Code, Section 5309).

• In lieu of any civil action, the Agricultural Commissioner may levy a civil penalty for up to \$2,500 for each violation (Food and Ag Code, Section 5311).

• In addition to any other action taken, any violation of these requirements may be liable civilly in an amount not to exceed \$10,000 for each violation (Food and Ag Code, Section 5310).

 Anyone that negligently or intentionally violates <u>any</u> quarantine regulation and imports a GWSS-infested plant that results in an infestation, or the spread of an infestation, may be civilly liable in an amount up to \$25,000 for each violation (Food and Ag Code, Section 5028(c)).

Other restricted plant materials (if you intend to bring in any of the following commodities from outside Imperial County please contact us before the shipment date):

Citrus species – All Citrus species are restricted from most locations within California.

Phoenix palms – All palms of the Phoenix genus (this includes *Phoenix roebelinii*, a common landscape plant)
 originating in California are prohibited, unless it is from certain portions of Riverside County.

 Florida nursery stock- Must comply with California State Interior Quarantine CCR. 3271 Burrowing and Reniform Nematodes, RIFA federal Quarantine and other quarantines may apply.

Arizona nursery stock- Must comply with California State Interior Quarantine CCR. 3261 Ozonium Root Rot.

Also, if you intend to remove any plants from the soil and ship them out of Imperial County you must be certified
free from Ozonium Root Rot. To do so you must be part of our program and you should contact our office.

If you have any questions please contact our office at (442) 265-1500.

Sincerely,

Nelson Perez

Deputy Agricultural Commissioner
Pest Detection and Eradication



Carlos Ortiz Agricultural Commissioner Sealer of Weights & Measures

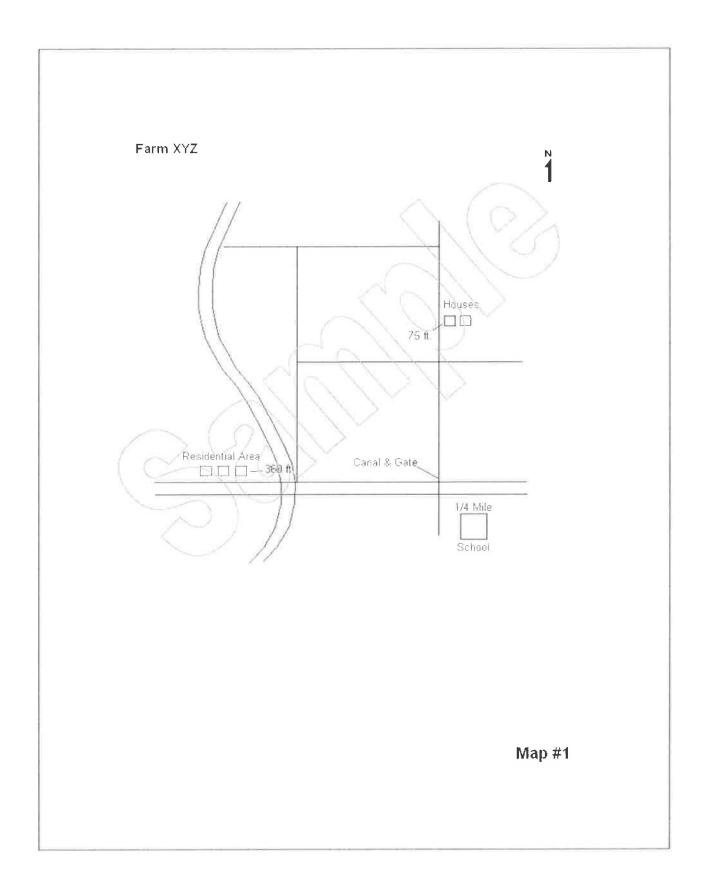
Jolene Dessert Asst. Agricultural Commissioner Asst. Sealer of Weights & Measures

2020/2021 Operator Identification Number (OIN) Instructions

- Fill out and sign the attached <u>Property Operator Acknowledgement Form</u> for each OIN. <u>It must be signed by the</u> owner, partner, or officer of the company.
- 2. Review the attached OIN printout, including contact information, for accuracy. Please include an email address. Put a single line through any information you wish to change and write in the correct information.
 - a. Remove any sites that will not be farmed during the OIN year.
 - Remove/correct commodities listed. For those sites that will not have a crop in the ground on July 1st or shortly after, list the crop as "uncultivated." Note: Commodities must be specific (head lettuce, leaf lettuce, napa cabbage, etc.)
 - c. Do not include/amend site ID's.
 - d. To add a new site, write in the canal and gate, and crop. Use additional paper or supplement forms as needed.

3. Maps

- a. Two clean, legible maps must be submitted. Maps must remain legible upon faxing or photocopying in black and white. Please keep a clean original to copy for each year's OIN, and make updates to sensitive sites as needed. Incorrect or rejected maps will delay the review and approval of your OIN.
- b. Map Criteria
 - i. Orient North to the top of the page.
 - ii. Depict the field(s) and all sensitive sites or potentially impacted areas within one mile. Sensitive sites include houses, schools, churches, businesses, the international border, residential areas or cities, and bodies of water. Be sure to update changes on your maps (new residence, etc.).
 - iii. Multiple fields are allowed on one map to the extent that they and the impacted areas remain clear and legible. Leave a one-inch border around the top and sides of the page and a 3-inch border on the bottom.
 - iv. All crossroads must be identified by name, and include the distance to the roads if not adjacent.
 - v. Distances from the field to the sensitive sites must be indicated and should be sufficiently accurate to allow applicators to use an appropriate buffer when needed.
 - vi. Schools within one mile of a field must be indicated on the map.
 - vii. Include a non-repeating map number on the lower right-hand corner and the OIN name on the top.
- c. The following will likely be rejected: Plat maps, aerial imagery or color maps, illegible/blurry maps, stamped maps.
- 4. <u>Return documents for review</u>, after completing all changes and preparing your maps. Submit to Pesticide Use Enforcement at 852 Broadway, El Centro, CA 92243. These changes will be reviewed, then made in the CalAgPermits system. We will call the OIN signer when the OIN is ready to be signed.
- 5. Note: Any supplements turned into our office in June will be automatically added to the new OIN.



2020/2021 Property Operator Acknowledgment and Designation of Agent

County of Imperial State of California

Opera	ator ID/Restricted Materials Permit Name	No. 13-21					
The	undersigned hereby acknowledges as for	ollows:					
1.	The Operator ID/Restricted Materials pern ☐ corporation ☐ partnership ☐ sole p	nit named above is a: roprietorship					
2.	I am the(title/position)	of the above named entity.					
3.		on the Operator ID/Restricted Materials permit identified sions, and representations made by the permittee. I amules, regulations, and permit conditions.					
Des	ignation of Agent / Limited Power of Att	torney					
4.	I hereby designate and appoint as my agent and attorney in fact:						
	Printed Name of Agent Designated to Sign the Oper	rator ID/Restricted Materials Permit					
	Telephone Number						
	be bound to the terms hereof until this pe writing. I understand and agree that this on behalf of the permittee in any and all n	sioner is relying on this appointment and agree that I will rmit expires or this appointment is revoked by me in appointment authorizes the above named person to act natters pertaining to the Operator ID/Restricted Materials t this agreement must be renewed annually.					
5.		ppointment does not relieve me of my responsibilities as perator ID/Restricted Materials permit identified above.					
	Operator Signature	Date					
	Print Your Name	Telephone Number					
	Address	City, State, Zip					
	E-mail						



Imperial County Summary of Production Agriculture Pesticide Regulations

Effective July 1, 2020 to June 30, 2021

Records That Property Operators/Growers Must Maintain (3CCR 6618, 6619, 6623-6627, 6723, 6723.1, 6724, 6728, and 6739, 6761.1, 6764):

- Restricted Materials Permit (RMP) or Operator ID form, maps, and supplements (two years)
- Pesticide use reports for all pesticides applied for two years (must include the date of application, property operator, operator ID number or RMP number, site ID, crop, acres, pesticides applied-including the EPA or CA State Registration number, completion date and time, time to reentry), and records must be filed by site/field if applied by a commercial applicator.
- Any records required for employees handling pesticides, including pesticide use records with employee name and date of use for any employee handling DANGER or WARNING organophosphate/carbamate (3 years).
- Pesticide Safety Information Series (PSIS) if you have employees handling pesticides or entering treated fields
- Safety Data Sheets (SDS) for all pesticides applied to your property

Records That Property Operator/Growers Must Submit (3CCR 6624, 6626, and 6627):

- Notice of Intent 24 hours prior to the application of California restricted materials.
- Pesticide use reports for the grower application of any pesticide by the 10th of the month following the application. Two forms: one for crops and one for non-crops (i.e., ditch banks, right-of-ways, etc.).
 "Pesticides" include all substances/materials intended to control, destroy, repel, or mitigate a pest and adjuvants. This definition includes glyphosate and organic materials, and all such use must also be reported.

Field Worker Safety Requirements (any employee entering a "treated" field) (3CCR 6618, 6761-6776)

- Property operators must have a method of informing employees or other contractors who may be
 entering a field or working within a ¼ mile of a field of ongoing applications or active restricted entry
 intervals (REI).
- Complete and central location display of PSIS A-9 (Hazard Communication) at work site.
- Display application-specific information at a central location with unimpeded access during hours of fieldworker operation (site ID, acreage, date and time application is completed, reentry interval, pesticide/adjuvant, and active ingredient, CA and EPA Registration numbers, and SDS).
- Do not allow any person, other than the applicator(s), to enter or remain in a treated area during an application.
- Fieldworker training ensure that all employees working in a treated field have been trained within the last year. Training requirements of 6764 have recently changed, and training material must be updated.
- Plan for emergency medical care in advance and post the location of emergency medical facilities at the work location. Immediately take all ill persons to a physician.
- Provide field worker decontamination facilities within a ¼ mile of workers soap, water (at least one gallon per employee), and single use towels.
- Comply with pesticide REI/or early entry requirements.
- Comply with pesticide warning and posting requirements as specified on the label and in 3CCR 6776.
 Posting is required for all products whose REI exceeds 48 hours.

Training Requirements for Handlers (training must be provided annually) (3CCR 6724):

- Employees must be trained before working with pesticides and for each type of pesticide they handle.
- Written training records kept for each employee (retained for 2 years), signed by the employee and certified trainer.

Office of the Agricultural Commissioner



Imperial County Summary of Production Agriculture Pesticide Regulations

Effective July 1, 2020 to June 30, 2021

- Certified Trainer must be qualified by Train the trainer, PAC, QAL, QAC, PCA, Farm Advisor, or other approved by Dir.
- Completed and centrally displayed PSIS A-8 (Hazard Communication)
- Written training program for handler employees. Training records must specifically address: (Note that the PSIS covers most of these topics)
 - o Format and meaning of information contained in pesticide product labeling.
 - o Applicator's responsibility to protect persons, animals, and property.
 - Need for limitations, appropriate use, and sanitation of personal protective equipment.
 - Safety requirements and procedures for handling, transporting, storing, and disposing of pesticides.
 - Where and in what form pesticides may be encountered (treated surfaces, residues on clothing/PPE/ application equipment, and drift)
 - Hazards of pesticides as identified in product labeling, SDS, or PSIS.
 - o Routes pesticides can enter the body.
 - o Signs and symptoms of overexposure.
 - Routine decontamination procedures. (1. Hand washing before eating, drinking, using the restroom, etc. 2. Shower with soap and water. 3. Changing into clean clothes. 4. Washing clothes separately from other laundry)
 - SDS contains information on hazards, emergency medical treatment, and other information
 - The location of the written hazard communication information for employees handling pesticides (PSIS A-8), other PSIS, and SDS.
 - The purposes and requirements for medical supervision, and documentation, if they fall into that category.
 - Emergency first aid and decontamination, including eye flushing for pesticide exposure.
 - How and when to obtain emergency medical care.
 - Heat-related illness prevention, recognition, and first aid training in accordance with 8CCR section 3395.
 - Requirements of the California Code of Regulations pertaining to pest control operations and environmental protection concerning pesticide safety, SDS, and PSIS.
 - Handlers must be 18 years old
 - o Environmental concerns such as drift, runoff, and wildlife hazards.
 - Field posting requirements and REIs
 - Employees should not take pesticides or containers home.
 - Potential hazards to children and pregnant women. Handlers should decontaminate prior to coming into contact with family members.
 - How to report pesticide use violations
 - Employee rights (receive information about pesticides to which they may have been exposed, that a doctor or other representative is also entitled to this information, the illegality of employer retaliation for pesticide complaints and that they should report suspected violations to the Ag. Commissioner.

Written Respiratory Protection Program – (keep records for 3 years) (3CCR 6739):

- Know if respirators are required by reading the labels of the pesticides for the products you plan to use.
- When respirators are required, you must provide medical evaluation, fit testing, a written training program, annual respiratory protection training, annual pesticide program evaluation, and recordkeeping for these documents.

Office of the Agricultural Commissioner



Imperial County Summary of Production Agriculture Pesticide Regulations

Effective July 1, 2020 to June 30, 2021

Medical Care and Medical Monitoring Requirements - (keep records for 3 years) (3CCR 6726 and 6728):

- Plan for emergency medical care for all employees using pesticides and <u>post</u> this information at the <u>worksite</u> (pickup, field). You must follow this plan and take staff for medical evaluation in the event of exposure or illness.
- When handling <u>any</u> organophosphate or N-methyl carbamate pesticide labeled DANGER or WARNING, maintain use records for <u>each employee</u>, which show the pesticide(s) used and date of each use.
- When an employee works with organophosphates or N-methyl carbamates labeled DANGER or WARNING for more than six days within any 30 days:
 - Employers must obtain medical supervision for employees and comply with the Doctor's Letter, which outlines the program and frequency of testing. A current copy of the medical supervision letter must be given to the Ag Commissioner's Office.
 - Employees must have cholinesterase baseline tests BEFORE they begin work, and must be retested at intervals based on 3CCR 6728 regulations and doctor's recommendation in the medical supervision letter.
 - o All medical records and test results shall be kept on file by the employer.

Protective Clothing, Safety Equipment, and Other Handler PPE Requirements (3CCR 6730-6738.4 and 6746):

- Whenever an employee is using any pesticide soap, water (3 gallons per handler), and single use towels must be available for washing at the worksite, in addition to an extra pair of clean coveralls to change into.
- When the label requires eye protection, the handler must have one pint of clean water available for emergency eyewash (in the cab of the application equipment), and the mix/load site must have at least 6 gallons of water available in a manner capable of delivering gently running water for at least 15 minutes.
- PPE must be provided and maintained by the employer. Employees cannot take PPE home. The
 employer must also ensure the proper use and storage of PPE.
- Eye protection and rubber gloves are required for all mixing and loading, when using hand or ground spray equipment, and when cleaning or repairing equipment. (CA law; may not be mandated on pesticide labels)
- Whenever protective eyewear is required, and the label does not identify a specific type, one of the
 following ANSI Z87 compliant items <u>must</u> be worn: 1. Safety glasses that provide front, brow, and
 temple protection, 2. Goggles, 3. Face shield, or a respirator with a full-face mask approved by NIOSH.
- Gloves 3CCR 6738.3 specifies various categories of glove materials. If the label specifies a category, the gloves must correspond. All gloves must be 14 mils or thicker except barrier laminate and polyethylene materials.
- Pesticide labels may also require a respirator, chemical resistant boots, apron, head covering, or specific clothing under coveralls.
- A clean, long-sleeved shirt and long pants or coveralls may be worn instead of label required PPE when
 handling CAUTION materials with a closed system. Coveralls and apron may be used when handling
 DANGER or WARNING materials instead of labels required PPE.
- A closed system must be used by employees for mixing and loading of pesticides when required by label or by precautionary statements. Tier 1 closed system: "Fatal if absorbed through skin"; Tier 2 closed system: "May be fatal if absorbed through skin."
- When an employee works with any DANGER or WARNING pesticide, a changing area must be available where the employee can change and wash at the end of the day.
- Maintain contact with employees working alone with DANGER pesticides every 2 hours in the daytime, every 1 hour at night.

Office of the Agricultural Commissioner



Imperial County Summary of Production Agriculture Pesticide Regulations

Effective July 1, 2020 to June 30, 2021

Minimal Exposure Pesticides - Buctril, Metasystox-R, Omite, Comite (3CCR 6790-6793):

- Must comply with Minimal Exposure Pesticide Safety User Requirements 3CCR 6793.
- Employers should have a copy of PSIS A-6 Minimal Exposure Pesticides available and ensure that employees handling these pesticides comply with it.

Pesticide Use Near Schoolsites (3CCR 6690-6692):

- Any production ag. site within ¼ mile of a schoolsite (Public K-12 and licensed daycares) is subject to
 application restrictions from 6:00 AM to 6:00 PM, Monday through Friday. The restrictions prohibit
 applications during these times based on the potential for drift created by the application method and
 the pesticide formulation.
- Any property operator of an ag. site within ¼ mile of a schoolsite must submit an annual notification to the schoolsite by April 30th, of all intended pesticide use for the upcoming school year. Pesticides intended to be used should be accurate for the active ingredient; however, the trade name need not be. Notifications must be amended 48 hours prior to use for unanticipated pesticides. If a property operator changes, the new property operator has 30 days to submit the notification. Annual notifications must be retained for 2 years.

Beekeeper Notification Requirements for Grower Applied Pesticides Toxic to Bees (3CCR 6652 and 6654):

- Must notify beekeepers participating in this program 48 hours <u>prior</u> to applying toxic pesticides to blooming crops when bees are within one mile regardless of the time of application.
- Follow specific pesticide label requirements for bees and bloom in all cases.

I have received a copy of these requirements and understand that the California Food and Agricultural Code establishes that violations of pesticide use and worker safety requirements are subject to civil penalties of up to \$5,000 per violation.

_____ Initial to acknowledge that you have read and understood the information in this document.

DPR Enforcement Branch

State of California
Department of Pesticide Regulation
OPERATOR IDENTIFICATION NUMBER APPLICATION
PR-ENF-016 (Rev. 9/09)
Page 1 of 1

OPERATOR (FIRM NAME)							TELEPHONE NUMBER	
MAILING ADDRESS (Number and Street, City,	State, ZIP Cod	fe)					1	
OPERATOR IDENTIFICATION NUMBER		ISSUING COUNTY			ISSUE DATE		EXPIRATION DATE	
LOCATION	SEC	TWN	RNG	COMMODI	TY	ACRES/UNIT	SITE IDENTIFICATION NUMBER	
						1		
	_							
		-						
							,	
_								
LIST ADDITIONAL COUNTIES AND OPERATO	OR IDENTIFICA	TION NU	IMBERS WE	IERE PESTICIDES MAY	RE APPLIED:			
1				4.				
2				5.				
3.				6				
SIGNATURE			TITLE				DATE	
			PREPARED	BY			DATE	



CANNABIS BUSINESSES: WHEN DO I NEED TO LICENSE AS A WEIGHMASTER?

On January 16, 2019, permanent cannabis regulations became effective for three licensing authorities in California:

- California Department of Food and Agriculture, CalCannabis Division (CDFA CalCannabis Division)
 California Code of Regulations, Title 3, Division 8
- California Department of Public Health, Manufactured Cannabis Safety Branch (CDPH MCSB)
 California Code of Regulations, Title 17, Division 1, Chapter 13
- California Department of Consumer Affairs, Bureau of Cannabis Control (CDCA BCC)
 California Code of Regulations, Title 16, Division 42

You need a weighmaster license if you have a license issued by CDFA CalCannabis Division and/or CDPH MCSB.

You do not need a weighmaster license if you only have one license, and that license was issued by CDCA BCC.

HOW DO I OBTAIN A WEIGHMASTER LICENSE?

Weighmaster licenses are issued by CDFA, Division of Measurement Standards, Weighmaster Program.

Go to the Weighmaster Program <u>webpage</u> where you can find Frequently Asked Questions, licensing information, and an application. (https://www.cdfa.ca.gov/dms/programs/wm/wm.html)

When filling out your application, choose the classification(s) that correctly describes your cannabis business.

Business Classification by Commodity

CANNABIS-RELATED ACTIVITIES				
Adult Use. Cultivator (nurseries, growers, and processors)	Medicinal Use. Cultivator (nurseries, growers, and processors)	Cannabis (other businesses Not Elsewhere Classified)		
Adult Use. Distributors/Transporter (Agents who supply products to other businesses, businesses that transport cannabis products from one point to another and/or provide quality assurance)	Medicinal Use. Distributors/Transporter (Agents who supply products to other businesses, businesses that transport cannabis products from one point to another and/or provide quality assurance)	Hemp (Cannabis plant fiber)		
Adult Use, Manufacturers (extractions, infusions, packaging, and labeling)	Medicinal Use. Manufacturers (extractions, infusions, packaging, and labeling)			
Adult Use. Microbusiness (business that engages in cultivation, manufacturing, distribution, and retail sale under one license)	Medicinal Use. Microbusiness (business that engages in cultivation, manufacturing, distribution, and retail sale under one license)			

You may submit your application and payment electronically or print and fill out a paper version and submit with your payment.

Weighmaster laws are in the California Business and Professions Code, Division 5. Weights and Measures, Chapter 7, Weighmasters.

You may access these from the California Legislative Information website

http://leginfo.legislature.ca.gov/faces/codes_displayText.xhtml?lawCode=BPC&division=5.&title=&part=&chapter=7.&article=

Weighmaster regulations are in the California Code of Regulations (CCR), Title 4, Division 9, Chapter 9.

You may access these from the WESTLAW website at:

https://govt.westlaw.com/calregs/Browse/Home/California/CaliforniaCodeofRegulations?guid=I51948 7C0D45911DEA95CA4428EC25FA0&originationContext=documenttoc&transitionType=Default&contextData=(sc.Default)

WHO HAS TO ISSUE WEIGHMASTER CERTIFICATES?

Each state agencies' regulations are slightly different [California Code of Regulations (CCR)].

You must issue a weighmaster certificate if you have a license from CDFA CalCannabis Division.

CCR Title 3 § 8213. Requirements for Weighing Devices and Weighmasters.

- (a) Weighing devices used by a licensee shall be approved, registered, tested, and sealed pursuant to chapter 5 (commencing with section 12500) of division 5 of the Business and Professions Code and its implementing regulations and registered with the county sealer consistent with chapter 2 (commencing with section 12240) of division 5 of the Business and Professions Code and its implementing regulations. Approved, registered, tested, and sealed devices shall be used whenever any one or more of the following apply:
 - (1) Cannabis and nonmanufactured cannabis products are bought or sold by weight or count;
 - (2) Cannabis and nonmanufactured cannabis products are packaged for sale by weight or count;
 - (3) Cannabis and nonmanufactured cannabis products are weighed or counted for entry into the track-and-trace system; or
 - (4) The weighing device is used for commercial purposes as defined in section 12500 of the Business and Professions Code.
- (b) In any county in which a sealer is unable or not required to approve, register, test, and seal weighing devices used by a licensee, the department may perform the duties of the county sealer in the same manner, to the same extent, and with the same authority as if it had been the duly appointed sealer in such county. In those instances, the department shall charge a licensee for its services using the schedule of fees established in Business and Professions Code section 12240.
- (c) For the purposes of this chapter a licensee must use wet weight or net weight. Wet weight and net weight shall be measured, recorded, and reported in U.S. customary units (e.g., ounce or pound); or International System of Units (e.g., kilograms, grams, or milligrams).
- (d) For the purposes of this chapter, "count" means the numerical count of the individual cannabis plants, seeds, or nonmanufactured cannabis product units.
- (e) Any licensee weighing or measuring cannabis or nonmanufactured cannabis product in accordance with subsection (a) shall be licensed as a weighmaster.
- (f) A licensed weighmaster shall issue a weighmaster certificate whenever payment for the commodity or any charge for service or processing of the commodity is dependent upon the quantity determined by the weighmaster in accordance with section 12711 of the Business and Professions Code and shall be consistent with the requirements in chapter 7 (commencing with section 12700) of division 5 of the Business and Professions Code.

You may have to issue a weighmaster certificate if you have a license from CDPH MCSB, but not if the measurement is only to be entered into the Track-and-Trace System.

CCR Title 17 § 40277. Weights and Measures.

- (a) Weighing devices used by a licensee shall be approved, tested, and sealed in accordance with the requirements in Chapter 5 (commencing with section 12500) of Division 5 of the Business and Professions Code, and registered with the county sealer consistent with Chapter 2 (commencing with section 12240) of Division 5 of the Business and Professions Code. Approved and registered devices shall be used whenever:
 - (1) Cannabis or cannabis product is bought or sold by weight or count;
 - (2) Cannabis or cannabis product is packaged for sale by weight or count;
 - (3) Cannabis or cannabis product is weighed or counted for entry into the track-and-trace system; and
 - (4) The weighing device is used for commercial purposes as defined in section 12500 of the Business and Professions Code.
- (b) For the purposes of this chapter, "count" means the numerical count of the individual cannabis product units.
- (c) Whenever the licensee is determining the weight, measure, or count of cannabis and cannabis products for the purposes specified in subsection (a), the weight, measure, or count shall be determined by a licensed weighmaster as required by Chapter 7 (commencing with section 12700) of Division 5 of the Business and Professions Code. The weighmaster certificate required under section 12711 of the Business and Professions Code shall not be required when cannabis or cannabis products are weighed for entry into the track-and-trace system.

You do not have to issue a weighmaster certificate if you are licensed only by CDCA BCC.

CCR Title 16 § 5049. Track and Trace Reporting.

- (a) A licensee shall record in the track and trace system all commercial cannabis activity, including:
 - (1) Packaging of cannabis goods.
 - (2) Sale and transfer of cannabis goods.
 - (3) Transportation of cannabis goods to a licensee.
 - (4) Receipt of cannabis goods.
 - (5) Return of cannabis goods.
 - (6) Destruction and disposal of cannabis goods.
 - (7) Laboratory testing and results.
 - (8) Any other activity as required pursuant to this division, or by any other licensing authority.
- (b) The following information shall be recorded for each activity entered in the track and trace system:
 - (1) Name and type of the cannabis goods.
 - (2) Unique identifier of the cannabis goods.

(3) Amount of the cannabis goods, by weight or count, and total wholesale cost of the cannabis goods, as applicable.

- (4) Date and time of the activity or transaction.
- (5) Name and license number of other licensees involved in the activity or transaction.
- (6) If the cannabis goods are being transported:
 - (A) The licensee shall transport pursuant to a shipping manifest generated through the track and trace system, that includes items (1) through (5) of this subsection, as well as:
 - (i) The name, license number, and licensed premises address of the originating licensee
 - (ii) The name, license number, and licensed premises address of the licensee transporting the cannabis goods.
 - (iii) The name, license number, and licensed premises address of the destination licensee receiving the cannabis goods into inventory or storage.
 - (iv) The date and time of departure from the licensed premises and approximate date and time of departure from each subsequent licensed premises, if any.
 - (v) Arrival date and estimated time of arrival at each licensed premises.
 - (vi) Driver license number of the personnel transporting the cannabis goods, and the make, model, and license plate number of the vehicle used for transport.
 - (B) Upon pick-up or receipt of cannabis goods for transport, storage, or inventory, a licensee shall ensure that the cannabis goods received are as described in the shipping manifest, and shall record acceptance or receipt, and acknowledgment of the cannabis goods in the track and trace system.
 - (C) If there are any discrepancies between the type or quantity of cannabis goods specified in the shipping manifest and the type or quantity received by the licensee, the licensee shall record and document the discrepancy in the track and trace system and in any relevant business record.
- (7) If cannabis goods are being destroyed or disposed of, the licensee shall record in the track and trace system the following additional information:
 - (A) The name of the employee performing the destruction or disposal.

- (B) The reason for destruction and disposal.
- (C) The entity disposing of the cannabis waste.
- (8) Description for any adjustments made in the track and trace system, including, but not limited to:
 - (A) Spoilage or fouling of the cannabis goods.
 - (B) Any event resulting in damage, exposure, or compromise of the cannabis goods.
- (9) Any other information as required pursuant to this division, or by any other applicable licensing authorities.
- (c) Unless otherwise specified, all transactions must be entered into the track and trace system within 24 hours of occurrence.
- (d) Licensees shall only enter and record complete and accurate information into the track and trace system and shall correct any known errors entered into the track and trace system immediately upon discovery.



SCALES USED FOR COMMERCIAL PURPOSES

All scales used for commercial purposes must meet strict standards for accuracy and customer visibility in the California Code of Regulations. Appropriate and suitable scales must be of a type approved by the Division of Measurement Standards and issued either a California Type Evaluation Program (CTEP) Certificate of Approval or a National Type Evaluation Program (NTEP) Certificate of Conformance before commercial use. This process is known as "Type Evaluation." See the CTEP Information Guide at: https://www.cdfa.ca.gov/dms/programs/ctep/CTEPInfoGuide.pdf

Step 1: Selecting a suitable scale to meet your business needs.

Step 2: Setting up your scale.

Step 3: Using and maintaining your scale.

Step 4: Notifying your County Weights and Measures Office.

Step 1: Selecting a suitable scale to meet your business needs.

Consider:

- Range of weighing (minimum and maximum capacities)
- Division (increment) size
- Precision (i.e., scales that comply with Accuracy Class I & II parameters)

Legal-for-trade scales purchased from a scale dealer or purchased online will require calibration before use. A Registered Service Agency (RSA) can assist you in the selection of a type approved and suitable scale. They will ensure the scale is accurate and correct, install and place the scale into commercial use pending inspection by a local weights and measures official, and can assist in the scale registration process. RSAs listings can be found at https://www.cdfa.ca.gov/dms/programs/rsa/rsa.html or via online searches.

Step 2: Setting up your scale.

- Scales must be installed and operated per the manufacturer's instructions and California laws and regulations.
- Scales must be placed on a level solid surface and properly used and maintained (refer to owner's manual).
- Legal-for-trade scales must be "inspected, tested and sealed" by a County Weights and Measures Office.
- Precision scales may need to be verified and recalibrated when moved to another location within a production facility or retail establishment.

Step 3: Using and maintaining your scale.

- Use the scale according to the owner's reference manual.
- Deduct "TARE" (packaging, wrappings, containers, labels etc.) to determine "NET" weight (NET = GROSS TARE).
- The owner or user is responsible for ensuring the accuracy and proper maintenance of a commercial scale.
- EVERYBODY benefits from an accurate scale. The customer is not cheated, and the seller is protected by weights and measures officials who ensure a level playing field for all competing businesses.

Step 4: Register a scale with your county.

- Most California counties have local ordinances requiring annual registration of commercial scales.
- Find your County Weights and Measures Office at: https://www.cdfa.ca.gov/exec/county/countymap/



SCALES USED FOR CANNABIS

For Harvest Weights, Bulk Packaging, Net Weight Verification and Weight Verification for Track and Trace Reporting.

	ass I & II Scale acities		Scale Division crements)*
Metric Units kilogram (kg)	US Standard Units pound (lb)	Metric Units gram (g)	US Standard Units pound (lb)
0.5 kg (500 g)	1 lb	0.5 g	0.001 lb
5 kg	10 lb	5 g	0.01 lb
50 kg	100 lb	50 g	0.1 lb
50 kg +	100 lb +	500 g +	1.0 lb +

*EXAMPLES: Capacity = 100 kg: min. div. can be (0.001 kg, 0.002 kg, 0.005 kg or smaller)
Capacity = 5000 lb: min. div. can be (1 lb, 0.2 lb, 0.5 lb, or smaller)

For Retail Packaging, Net Weight Verification, and Retail Sales from Bulk.

Typical Weighing Range	Maximum Scale Division Size (Increments)
0-1 gram (g)	0.01 g
Between 1-10 g	0.01 g
Between 10-100 g	0.1 g
Between 100-1,000 g	1 g
Between 1/8 ounce (oz) to 1/2 oz	0.0005 oz (0.00002 lb) (0.01 g)*
Between 1/2+ oz to 1 oz	0.005 oz (0.0002 lb) (0.1 g)*
Greater than 1 oz	0.05 oz (0.002 lb) (1 g)*

^{*}Conversions rounded to nearest legal division size.

Additional Resources

California Weights and Measures Laws and Regulations	www.cdfa.ca.gov/dms/publications .html
Buying Legal-for-Trade Scales Online	ncwm.net/resource/consumer-information
National and California Type Evaluation Program - Certificate Search Database	ncwm.net/ntep/cert_search and cdfa.ca.gov/dms/ctep.html
California Weighmaster Requirements	https://www.cdfa.ca.gov/dms/prog rams/wm/wm.html

SALES BY WEIGHT:

A business needs to determine weight of:

- containers/packages of trimmings,
- containers/packages of product, andpackages of dried flower.

These different types of containers and packages will likely require scales of different capacities and division sizes due to basic suitability requirements.

Scale 1: For weighing 1 lb net weight packages the grower could use a 1 kg x 0.001 kg scale (1000 g x 1 g).

Scale 2: For weighing 1 gram net weight packages the grower could use a 500 g x 0.01 g scale.

This may include, but is not limited to packages of:

- Usable cannabis (buds, flowers)
- Edibles
- Topicals (ointments, creams, balms, emollients)
- Shatter (cannabis concentrate)

SALES BY VOLUME:

Cannabis products in liquid form are sold by volume, e.g., milliliters (ml) and fluid ounces (fl oz).

This may include, but is not limited to packages of:

- Oils
- Tinctures
- Extracts



CALIFORNIA WEIGHTS AND MEASURES LABEL REQUIREMENTS

Cannabis products sold in California must also meet the labeling requirements for the California Department of Public Health. Contact the appropriate agency for specific requirements.

This is a brief summary of regulations adopted by the State of California, pursuant to the Fair Packaging and Labeling Act, for packages in general. For complete requirements, consult the California Code of Regulations (CCR), Title 4. Other agencies may have different or additional labeling requirements (e.g., ingredient, nutritional labeling, pharmacological, safety related). Those requirements are not covered in this guide.

Packages and their labels should enable consumers to obtain accurate information as to the quantity of the contents and should facilitate value comparisons.

The three basic requirements are:

- 1. A declaration of **identity** that is the common or usual name of the commodity.
- 2. A declaration of **responsibility** that includes the **name**, **address**, **and zip code** of the manufacturer, packer, or distributor. A street address is required if the name is not listed in a current directory, which can include an online source. The connection of a distributor must be shown (e.g., "packed for, distributed by"). This statement is not required to be on the principal display panel.
- 3. A declaration of the **quantity** of the commodity in the lower 30% of the principal display panel area, in a size depending upon the area of the principal display panel.

<u>Units of Weight or Measure:</u> Both SI (metric) and inch-pound units are **required** for most consumer packages. SI units may appear first and the converted value must not overstate the net contents. Exceptions include: labels printed before February 14, 1994, random weight packages, foods packed at retail, camera film, audio and video recording media. There may be different requirements for the following federally regulated commodities: meat, poultry, alcoholic beverages, drugs, cosmetics, insecticides, fungicides, rodenticides, and tobacco products.

CONSUMER PACKAGES

<u>Principal Display Panel Area Determination:</u> This area, not the area of the label, determines the minimum height requirement of the declaration of quantity (see table).

- 1. A rectangular package where an entire side is the principal display panel height times width.
- 2. A cylindrical or nearly cylindrical container 40% of the product of the height times the circumference.
- 3. Other shaped containers 40% of the entire square area of the container.
- 4. Obvious principal display panels the actual square area of the panel.

Determination of the principal display panel shall exclude tops, bottoms, flanges at tops and bottoms of cans, and shoulders and necks of bottles or jars.

	Minimum Height of Numbers	and Lette	ers for Prin	ncipal Displa	ay Panel	
	Area of Principal Display Panel		of Num	m Height bers and (Printer)	Label In	m Height formation or Molded)
	32 cm² (5 in ²) or less		1.6 mm	(1/16 in)	3.2 mm	(1/8 in)
Over	32 cm ² (5 in ²) to 161 cm ² (2	25 in ²)	3.2 mm	(1/8 in)	4.8 mm	(3/16 in)
Over	161 cm² (25 in ²) to 645 cm² (1	00 in ²)	4.8 mm	(3/16 in)	6.4 mm	(1/4 in)
Over	645 cm ² (100 in ²) to 2581 cm ² (4	00 in ²)	6.4 mm	(1/4 in)	7.9 mm	(5/16 in)
Over	281 cm ² (400 in ²)		12.7 mm	(1/2 in)	14.3 mm	(9/16 in)

<u>Proportion:</u> Letters of a declaration of quantity must not be more than three (3) times as high as they are wide. Except for blown or molded declarations, the style of type or lettering shall be bold, clear, and conspicuous against its background.

<u>A Free Area:</u> A free area, equal to at least the height of the lettering, is required above and below the quantity declaration. At each end, the free area must be equal to twice the width of the capital "N" of the style and size of type used.

<u>Decimal Fractions</u>: Decimal fractions may be carried to three places. SI unit declarations may contain only decimal fractions. Decimal fractions are permitted in inch-pound declarations.

<u>Common Fraction:</u> Common fraction use is restricted to inch-pound units and is normally limited to halves, quarters, eighths, sixteenths, and thirty-seconds to the lowest term. Each number of a fraction in a declaration of quantity must be at least 1/2 the minimum height.

Abbreviations:

Inch-pound:

avdp, lb, oz, gal, qt, pt, yd, ft, in, sq, and cu

SI units:

kg, g, mg, L or I, mL or ml, m, cm, mm, m, m², dm², cm², m³, dm³, and cm³

Both systems may use: wt, fl, liq, dr, dia, pc, ea, and ct

Periods and plural forms are not recommended for inch-pound units and are prohibited for metric.

Rule of 1000 for SI Units: Numerical values should be between 1 and 1000 (e.g., 500 g not 0.5 kg; 1.96 kg not 1960 g; 750 ml not 0.75 l; 750 mm or 75 cm not 0.75 meters).

Weight Declarations: The words "net mass" or "net weight" are optional.

Less than 1 kilogram:

must be stated in grams, decimals of a gram or milligrams.

1 kilogram or more:

kilograms and decimals of a kilogram up to three places.

Less than 1 pound:

must be stated as ounces or fraction of ounces.

1 pound or more:

in pounds, with remainder in fractions of pounds, or ounces and fractions of

ounces.

<u>Fluid Declarations:</u> The words "net" or "net contents" are optional. "Fluid" is required with ounces (e.g., 12 fl oz) unless the meaning is obvious by association (e.g., 1 pint 4 ounces).

Less than 1 liter:

must be stated in milliliters.

1 liter or more:

liters and decimal fractions of a liter up to three places.

Less than 1 pint:

fluid ounces and fractions of an ounce.

1 pint to less than 1 gallon: largest whole unit (quarts or pints as appropriate), with remainder in

ounces, fractions of a pint or a quart. (2 quarts may be stated as 1/2

gallon)

1 gallon or more: gallons and fractions of a gallon.

<u>Supplementary Declarations:</u> Non-required quantity declarations are not permitted on the principal display panel.

<u>Qualifying Statements:</u> Quantity declarations containing qualifying words are not permitted. Words such as "minimum," "approximately," "when packed," or any words that tend to exaggerate are considered qualifying words.

<u>Multi-Unit</u>, <u>Combination or Variety Packages</u>: Consult California Code of Regulations, Title 4, for specific requirements.

NONCONSUMER PACKAGES

Nonconsumer Package: This term applies to any package other than a consumer package, and particularly a package intended solely for industrial or institutional use or for wholesale distribution.

<u>Basic Requirements:</u> A declaration of identity of the commodity, the name, address, and zip code of the packer, and a declaration of quantity shall be prominently and conspicuously displayed on the outside of the package.

<u>Declaration of Quantity:</u> The declaration of quantity shall be in the largest whole unit. SI and inch-pound units may be used, individually or together.

EXEMPTIONS FROM LABELING REQUIREMENTS

<u>Bulk Foods Repacked and Sold by Retailer - Food and Drug Administration (FDA) Retail Food Labeling</u> Exemptions

FDA regulations specify that foods received by retailers in bulk quantities that are repackaged by the retailer and displayed for sale on the premises, are exempt from:

- 1. Net content statements if it is obvious that they are to be weighed, measured, or counted, within view of the customer or in compliance with the customer's order. [21 CFR § 1.24(a)(l)]
- 2. Identity statements if a placard, counter card, or the master container bears the identity statement. [21 CFR § 101.100(b)(3)]
- 3. Responsibility statements. [21 CFR § 101.100(b)(l)]

Commodities Packed and Sold on the Same Premises

A package sold on the same premises where it was packed is not required to have a declaration of responsibility (i.e., name and address of the manufacturer, packer, or distributor). [CCR § 4510 UPLR 5]

However, the package must still have the declarations of quantity and identity. [CCR § 4510 UPLR 3, 4, 6, 7]

Random Weight Packages

These are packages from a lot having identical labels **except** for the net weight. An example would be packages of bricks of cheese labeled: *Extra Sharp Cheddar, Audry Cheese Company, Sell by April 25 '18*, each package having a different net weight ranging from 0.94 to 1.64 lb.

As of January 1, 2000, a random weight package must bear a label conspicuously declaring:

- a) the net weight
- b) unit price
- c) the total price

[CCR § 4510 UPLR 6.16, 11.1]

Exemptions

- 1. If the random weight package is packaged for sale at another location, the unit price and total price may be omitted providing they are on the package at the time of sale. [CCR § 4510 UPLR 6.16]
- 2. Random weight packages are not required to be labeled with the net weight if they are "sold intact and intended to be weighed and marked with the correct quantity statement prior to or at the point of retail sale." For this exemption, no quantities can be represented on the package prior to being weighed or measured at the time of sale. The outside container is required to bear a label declaration of the total net weight. [CCR § 4510 UPLR 11.26]

A random weight package will have a conspicuous label stating:

- a) net weight
- b) price per pound
- c) total sales price

It is exempt from the requirements for:

- a) SI (Metric) quantity labeling
- b) type size
- c) placement in the lower 30% of the principal display panel free area

[CCR § 4510 UPLR 11.1]

- 3. If the random weight package does not state the net weight, price per pound and total sales on the same label at the time of sale, it must conform to all package labeling requirements. This includes placement, letter size, color contrast, prominence, etc., unless it is done as an indirect sale. [CCR § 4510 UPLR 11.1 and 11.1.1]
- 4. Indirect sales, such as internet orders, shall be exempt from the labeling requirements of unit price and total price when at the time of delivery, the package is marked with a statement of net weight and all of the following requirements are met:
 - (a) the unit price is set forth and established in the initial product offering
 - (b) the maximum possible net weight, unit price, and maximum possible price are provided to the customer by order confirmation when the product is ordered
 - (c) at delivery, the customer receives a receipt bearing the following information: identity, declared net weight, unit price, and the total price. [CCR § 4510 UPLR 11.1.1]

Carlos Ortiz

CALIFORNIA

Office of the

Agricultural Commissioner

Sealer of Weights and Measures

Agricultural Commissioner Sealer of Weights and Measures

. Folono Dessort

Asst. Agricultural Commissioner Asst. Sealer of Weights and Measures

POINT-OF-SALE SCANNERS & ELECTRONIC PRICING DEVICES

The Imperial County Weighing and Measuring Devices and Point-of-Sale Systems ordinance (Chapter 5.68) requires businesses to register with the Imperial County Sealer of Weights and Measures Department and pay an annual registration fee. Registration certificate fees are based on the number of point of sale stations at each retail location. This registration certificate is required in addition to any other certificate, license or permit which may be required by the county, cities, or any public entity. Any registration certificate for which fees have not been paid within forty—five (45) days from the date that such payment is due, will be subject to a twenty percent (20%) penalty. See the attached fee schedule for reference.

All retail locations that utilize a point of sale system are subject to the county ordinance. Such systems include Universal Product Code (UPC) scanners, price look-up codes, or any other system that relies on the retrieval of electronically stored information to complete a transaction. Per the ordinance, all systems shall be available for testing and inspection by the county sealer of weights and measures.

The Imperial County Weights and Measures Office enforces the California Business and Professions Code as well as the California Code of Regulations as it pertains to point-of-sale systems. Below is a summary of applicable code sections:

In accordance to the California Business and Professions Code § 12024.2 and § 12024.6, it is unlawful for any person, at the time of sale of a commodity, to do any of the following:

- Charge an amount greater than the price, or to compute an amount greater than a true extension of a price per unit, that is then advertised, posted, marked, displayed, or quoted for that commodity.
- Charge an amount greater than the lowest price posted on the commodity itself or on a shelf tag that
 corresponds to the commodity, notwithstanding any limitation of the time period for which the posted price
 is in effect.

• No person, firm, corporation, or association shall advertise, solicit, or represent by any means, a product for

sale or purchase if it is intended to entice a customer into a transaction different from that originally

represented.

In accordance to the California Business and Professions Code sections § 13300-13303 and § 12024.6:

• Any business that uses a point-of-sale system must have a display of the prices charged visible to the

customer from a reasonable and typical position

· When a price reduction or discount regarding an item is advertised, the checkout system customer indicator

shall display either the discounted price for that item, or alternatively, the regular price and a credit or

reduction of the advertised savings

• Any surcharges and the total value to be charged for the overall transaction also shall be displayed for the

consumer at least once before the consumer is required to pay for the goods or services

"Point-Of-Sale System" means any computer or electronic price look-up system that retrieves the price of the

item being purchased

The Imperial County Sealer of Weights and Measures is authorized to levy a civil penalty against a person violating

any provision of this law or regulation adopted pursuant to this law, of not more than one thousand dollars

(\$1,000) for each violation.

Please remember that it is the responsibility of the owner/operator of a business to obtain a current registration

from the Sealer's Office before using an electronic point-of-sale checkout system. Our office is open to the public

from 8:00AM to 5:00PM, Monday through Friday. If you have any questions or need assistance, please contact us

at (442) 265-1500. We will be happy to assist you.

Sincerely,

Margo Sanchez

Deputy Sealer of Weights & Measures

Special Projects Division



Carlos Ortiz
Agricultural Commissioner
Sealer of Weights & Measures

Jolene Dessert

Asst. Agricultural Commissioner Asst. Sealer of Weights & Measures

ANNUAL REGISTRATION/RENEWAL APPICATION (expires December 31, 2022)

Registra	ation No.:		F	Please update	any outdated	or missing inf	ormation
Company Headqu	arters:						
Name:			(Contact:			
Mailing Address:				Phone:			_
City/State/Zip:				Fax:			
				Email:			
Physical Location:							
Business Name:			Primary C	Contact:			
Physical Address:			_	Phone:			
City/State/Zip:			- -	Fax:			
Device Type	Location Fee	Quantity	Fee per Device	Device Fee Subtotal	DMS Fee per Device	DMS Fee Subtotal	Device Total
		l			TOTAL	FEES DUE:	
For Dep	artment Use Only			Make check	or money orde	r pavable to:	
DMS Receipt #:	DMS Date:		ı	MPERIAL COU		• • • • • • • • • • • • • • • • • • • •	5
Deposit #:	Deposit Date:				852 Broadway Centro, CA 922		
i CERTIFY TH	AT THE INFORMATION	I SUBMITTEI	O IN THIS A	PPLICATION	IS TRUE AND	CORRECT.	
I CERTIFY TH	AT THE INFORMATION	I SUBMITTEI	O IN THIS A	PPLICATION	IS TRUE AND	CORRECT.	

Print Name of Authorized Representative Signature Date

We gladly accept checks.

If your check is returned unpaid, your account will be debited electronically for the original amount and electronically or via paper for the state's maximum allowable service fee. Payment by check constitutes authorization of these transactions. You may revoke this authorization by calling (800) 666-5222, ext. 2, to arrange payment for any outstanding checks and service fees due. www.fiserv.com

County of Imperial Division of Weights and Measures

Registration Fees = Location fee + Device fee + DMS fee (State Surcharge)

Fees are based on a statewide fee structure approved by the State Legislature and Governor. Fees partially offset the cost of administering the commercial weighing and measuring program, and are based on the number and type(s) in use per location. These fees have been adopted in the Imperial County Ordinance Chapter 5.68 and are authorized by the California Business and Professions Code: Device Fees Section 12240(f)-(t); Location Fee Section 12240(u); State Administrative Fee: Section 12241 and California Code of Regulations Title 4, Division 9, Chapter 3, Article 3, Section 4075.

All fees are due and payable by January 1st. Any registration paid after forty-five (45) days will be considered delinquent and be subject to penalties. The penalties are twenty percent (20%) of total device registration fee and location fee accruing each forty-five (45) days in arrears.

Device Location Fee: Each location (scanner/point-of-sale excluded) is charged a location fee of \$100. A location is considered a business with one or more types of devices that require specialized testing equipment that will necessitate more than one trip. Additionally, if a commercial device is installed on a vehicle, each vehicle is considered a single location.

Device Registration Fees	Fee per Device	DMS fee per Device
CNG Meter	\$20.00	\$16.00
Computing Scales <2,000#	\$20.00	\$2.20
Counter Scale < 2,000#	\$50.00	\$2.20
Electric Submeter	\$3.00	\$0.50
Fabric/Cord/Wire	\$20.00	\$2.20
Hanging Scale < 2,000#	\$50.00	\$2.20
Hanging Scale 2,000-10,000#	\$150.00	\$16.00
Hopper & Tank > 10,000#	\$250.00	\$24.00
Hopper & Tank 2,000-10,000#	\$150.00	\$16.00
L.P.G. Meter	\$185.00	\$16.00
ivestock Scale > 10,000#	\$150.00	\$24.00
Livestock Scale 2,000-10,000#	\$100.00	\$16.00
Misc. Measuring Devices	\$20.00	\$2.20
Misc. Weighing Devices < 2,000#	\$50.00	\$2.20
Monorail/Meat < 2,000#	\$50.00	\$2.20
Monorail/Meat 2,000-10,000#	\$150.00	\$16.00
Odometers	\$60.00	\$2.20
Platform/Dormant <2,000#	\$50.00	\$2.20
Platform/Dormant > 10,000#	\$250.00	\$16.00
Platform/Dormant 2,000-10,000#	\$150.00	\$16.00
Class II Scale (Non-prescription/jewelry)	\$20.00	\$2.20
Pres/Jewel Scale <2,000#	\$80.00	\$2.20
Railway Scale > 10,000#	\$250.00	\$24.00
Retail Meter Fuel (Gas pumps)	\$20.00	\$2.20
Retail Water Meter (Dispensers, Vending)	\$20.00	\$2.20
Vehicle Meter (Any vehicle mounted meter)	\$75.00	\$2.20
Vehicle Scale > 10,000#	\$250.00	\$24.00
Water Submeters	\$2.00	\$0.50
Wholesale Meter (Stationary Hi-volume sale)	\$75.00	\$2.20
Scanner/Point of Sale Registration Fees	Fee per Scanners	DMS Fee per Scanners
Scanners (1-3)	\$89.00	\$0.00
Scanners (4-16)	\$129.00	\$0.00
Scanners (17-30)	\$190.00	\$0.00
Scanners (31 or more)	\$240.00	\$0.00

Please note that some device types cap at \$1,000 per location. If you have any questions please call the Division of Weights and Measures at (442) 265-1500.



Office of the Saricultural Sealer of Weights and Measures

Agricultural Commissioner Sealer of Weights and Measures

Asst. Agricultural Commissioner Asst. Sealer of Weights and Measures

July 29, 2022

Michael Abraham, Assistant Director Imperial County Planning & Development Services 801 Main Street El Centro, CA 92243

Re: Commercial Cannabis Activity #22-0004, 22-0005, 22-0006 and 22-0007

Ms. Moran:

Our department has reviewed the documents pertaining to Commercial Cannabis Activity #22-0004, 22-0005, 22-0006 and 22-0007 for applicant His and Herbs, Inc., Company who proposes a new 26,250 square foot facility for commercial cannabis operations (cultivation, manufacturing, distribution and virtual retail sale) at 2185 Sunset Drive, Salton City (Thermal), CA 92274.

As required by Title 9 Division 3 Section 90302.04, Commercial uses, to landscape, our office asks that if plant material is not sourced from a nursery within Imperial County, the applicant must follow the requirements for movement of plant material into Imperial County from other counties or from out of state. The applicant can contact our Pest Detection and Eradication Division for any questions regarding the quarantines of movement of plant material, as there are several guarantines that must be observed.

Regarding the commercial cannabis dispensary operations, please refer to the handouts attached. The handouts will help in determining what type of scale(s) will be required for their operations. As referred in the business and planning project, the applicant will utilize point of sale equipment and scales. Please be advised that any commercial weighing and measuring devices are required to be type approved for commercial use and must be registered, inspected and sealed by our office on an annual basis. Any point of sale devices or scanners used in retail sale transactions are also required to be registered and inspected.

If you or the applicant has any questions, please feel free to contact our office at (442) 265-1500.

Regards,

Carlos Ortiz

Agricultural Commissioner Sealer of Weights & Measures

COUNTY EXECUTIVE OFFICE

Miguel Figueroa
County Executive Officer
miguelfigueroa@co.imperial.ca.us
www.co.imperial.ca.us



County Administration Center 940 Main Street, Suite 208 El Centro, CA 92243

Tel: 442-265-1001 Fax: 442-265-1010

August 8, 2022

TO: Michael Abraham, Planning and Development Services Department

FROM: Rosa Lopez, Executive Office

SUBJECT: Request for Comments – His and Herbs, Inc CUP 22-0011, 22-0012, 22-0013 and 22-0014

The County of Imperial Executive Office is responding to a Request for Comments Conditional Use Permit 22-0011, 22-0012, 22-0013 and 22-0014 His and Herbs, Inc project. The Executive Office would like to inform the developer of conditions and responsibilities should the applicant seek a Conditional Use Permit (CUP). The conditions commence prior to the approval of an initial grading permit and subsequently continue throughout the permitting process. This includes, but not limited to:

- Sales Tax Guarantee. The permittee is required to have a Construction Site Permit reflecting the project site address, allowing all eligible sales tax payments are allocated to the County of Imperial, Jurisdictional Code 13998. The permittee will provide the County of Imperial a copy of the CDTFA account number and sub-permit for its contractor and subcontractors (if any) related to the jobsite. Permittee shall provide in written verification to the County Executive Office that the necessary sales and use tax permits have been obtained, prior to the issuance of any grading permits.
- Construction/Material Budget: Prior to a grading permit, the permittee will provide the County Executive Office a construction materials budget: an official construction materials budget or detailed budget outlining the construction and materials cost for the processing facility on permittee letterhead.

Should there be any concerns and/or questions, do not hesitate to contact me.

Application

CONDITIONAL USE PERMIT I.C. PLANNING & DEVELOPMENT SERVICES DEPT. 801 Main Street, El Centro, CA 92243 (760) 482-4236

 PROPERTY OWNER'S NAME NxNW, LLC, Christopher D'Avignon, CEO and Executive Chairmai 	n cd@1790gr		
2. MAILING ADDRESS (Street / P O Box, City, State) 7918 El Cajon Blvd., N361, La Mesa, CA	ZIP CODE 91942	PHONE NUMBE 619-933-9819	R
3. APPLICANT'S NAME His & Herbs, Inc.	EMAIL ADDR	RESS	
4. MAILING ADDRESS (Street / P O Box, City, State) 3876 La Mesa Blvd., La Mesa, CA	ZIP CODE 91942	PHONE NUMBE 619-821-4131	ER
4. ENGINEER'S NAME CA. LICENSE 290934	E NO EMAIL ADDR		
5. MAILING ADDRESS (Street / P O Box, City, State) 341 Crown Court, Imperical, CA	ZIP CODE 92251	PHONE NUMBE 760-355-5600	
ASSESSOR'S PARCEL NO. 014-041-007-000 and 014-041-004-001	SIZE OF PROPEI	RTY (in acres or square foot)	ZONING (existing) M-1
PROPERTY (site) ADDRESS 185 Sunrise Drive, Thermal, CA 92274 and 1385 Be	el Air Ave., Salton Cit	ty, CA 92274	- vidis
B. GENERAL LOCATION (i.e. city, town, cross street) Thermal, cross street Cleveland Avenue			
LEGAL DESCRIPTION Lot 12 Block 11 Tract 570 FM Lot 9 Block 11 Tract 570 FM			
11. DESCRIBE PROPOSED USE OF PROPERTY (list and described) 12. DESCRIBE PROPOSED SEWER SYSTEM Connect to Connect to DESCRIBE PROPOSED WATER SYSTEM Connect to DESCRIBE PROPOSED FIRE PROTECTION SYSTEM A	ce in detail) Commercia t local sewer district sew local water system (CV An automatic sprinkler s	Cannabis Cultivation for the lines at streets WD) ystem shall be installed the	acility roughout the building
10. DESCRIBE PROPOSED USE OF PROPERTY (list and described to the property of t	ce in detail) Commercia commerci	rer lines at streets WD) ystem shall be installed the	roughout the building
11. DESCRIBE CURRENT USE OF PROPERTY 12. DESCRIBE PROPOSED SEWER SYSTEM 13. DESCRIBE PROPOSED WATER SYSTEM 14. DESCRIBE PROPOSED FIRE PROTECTION SYSTEM 15. IS PROPOSED USE A BUSINESS? 16. IS PROPOSED USE A BUSINESS? 17. Yes	local sewer district sew local water system (CVAn automatic sprinkler street) IF YES, HOW MAN' 5-15	ver lines at streets WD) ystem shall be installed the YEMPLOYEES WILL BE	roughout the building
11. DESCRIBE CURRENT USE OF PROPERTY Vacant lot 12. DESCRIBE PROPOSED SEWER SYSTEM Connect to 13. DESCRIBE PROPOSED WATER SYSTEM Connect to 14. DESCRIBE PROPOSED FIRE PROTECTION SYSTEM A 15. IS PROPOSED USE A BUSINESS? Yes	local sewer district sew local water system (CVAn automatic sprinkler street) IF YES, HOW MAN' 5-15	rer lines at streets WD) system shall be installed the remaining the result of the remaining the rem	roughout the building
10. DESCRIBE PROPOSED USE OF PROPERTY (list and described	local sewer district sew local water system (CV An automatic sprinkler system) 5-15 A. SIT B. FE	rer lines at streets WD) system shall be installed the remaining the result of the remaining the rem	roughout the building
11. DESCRIBE CURRENT USE OF PROPERTY Vacant lot 12. DESCRIBE PROPOSED SEWER SYSTEM Connect to 13. DESCRIBE PROPOSED WATER SYSTEM Connect to 14. DESCRIBE PROPOSED FIRE PROTECTION SYSTEM A 15. IS PROPOSED USE A BUSINESS? Yes	local sewer district sew local water system (CVAn automatic sprinkler system 5-15 A. SIT B. FE C. OT	Ver lines at streets VWD) ystem shall be installed the Y EMPLOYEES WILL BE BOURSEN SUPPORTY IE PLAN E	roughout the building
11. DESCRIBE CURRENT USE OF PROPERTY Vacant lot 12. DESCRIBE PROPOSED SEWER SYSTEM Connect to 13. DESCRIBE PROPOSED WATER SYSTEM Connect to 14. DESCRIBE PROPOSED FIRE PROTECTION SYSTEM A 15. IS PROPOSED USE A BUSINESS? Yes	local sewer district sew local water system (CVAn automatic sprinkler system 5-15 A. SIT B. FE C. OT	ver lines at streets WD) ystem shall be installed the Y EMPLOYEES WILL BE BOURSEN SUPPORTY IF PLAN E THER	roughout the building
11. DESCRIBE CURRENT USE OF PROPERTY Vacant lot 12. DESCRIBE PROPOSED SEWER SYSTEM Connect to 13. DESCRIBE PROPOSED WATER SYSTEM Connect to 14. DESCRIBE PROPOSED FIRE PROTECTION SYSTEM A 15. IS PROPOSED USE A BUSINESS? Yes	local sewer district sew local water system (CVAn automatic sprinkler system 5-15 A. SIT B. FE C. OT	ver lines at streets WD) ystem shall be installed the Y EMPLOYEES WILL BE BOURSEN SUPPORTY IF PLAN E THER	roughout the building AT THIS SITE?
11. DESCRIBE CURRENT USE OF PROPERTY Vacant lot 12. DESCRIBE PROPOSED SEWER SYSTEM Connect to 13. DESCRIBE PROPOSED WATER SYSTEM Connect to 14. DESCRIBE PROPOSED FIRE PROTECTION SYSTEM A 15. IS PROPOSED USE A BUSINESS? Ves	local sewer district sew local water system (CVAn automatic sprinkler system 5-15 A. SIT B. FE C. OT D. OT	ver lines at streets WD) ystem shall be installed the Y EMPLOYEES WILL BE TE PLAN E THER THER	roughout the building AT THIS SITE?
12. DESCRIBE PROPOSED SEWER SYSTEM Connect to 13. DESCRIBE PROPOSED WATER SYSTEM 14. DESCRIBE PROPOSED FIRE PROTECTION SYSTEM A 15. IS PROPOSED USE A BUSINESS? Yes No I / WE THE LEGAL OWNER (S) OF THE ABOVE PROPERTY CERTIFY THAT THE INFORMATION SHOWN OR STATED HEREIN IS TRUE AND CORRECT NXNW, LLC, Christopher Davignon, CEO and Executive Chairman 3/30/22 Print Name Date Signature	local sewer district sew local water system (CV An automatic sprinkler single FE C. OT D. OT	ver lines at streets WD) ystem shall be installed the Y EMPLOYEES WILL BE EPLAN E THER THER	roughout the building AT THIS SITE?



HIS & HERBS, INC. PROJECT DESCRIPTION CULTIVATION

2185 Sunrise Drive, Thermal, CA 92274



The 26,250 sq. ft. Cannabis Production facility located at 2185 Sunrise Drive, Thermal, CA 92274, will be a fully integrated operation consisting of a 20-30' building shell on a foundation, with primary metal columns located on the east and west sides of the floor plan. The building will be centered on the lot to allow room around the perimeter for equipment and emergency access. The parking and retention basin (if required) will be located at 1385 Bel Air Avenue adjacent to the property by recording reciprocal agreements. Solar panels will be utilized in covered parking and rooftop applications to offset power consumption and provide shade for employee vehicles.

Licensee will operate under the following California Department of Cannabis Control license: Cultivation - Type 3A Cultivation Indoor Medium Cultivation License, 10,001-22,000 sf of canopy. Cultivation activities may include propagation of mother plants and clones, vegetation, flowering, harvesting, drying, curing, and secure storage.

The facility will include shared office space for security, accounting, Track-and-Trace monitoring, and supply storage. Shared staff facilities and common areas will include kitchen, shower facilities, and lockers. The design incorporates workflow and lean manufacturing principles to maximize efficiencies, while also minimizing the possibility of cross-contamination between areas. Each clone, veg, flower, dry, cure and processing area will be accessed independently of the others to mitigate the spread of pests and reduce possible diversion.

Clones will be grouped into lots of not more than 100 plants. Each group will be tagged with a state-issued Unique Identifier (UID) and entered into the Track-and-Trace system. Mature plants will be transferred to veg and flower rooms and individually tagged with a UID. Each movement of the plant through the cultivation and manufacturing process within the facility will be entered into the Track-and-Trace system.

Plant growing cycles will be staged to produce a crop ready for harvest every 2-4 weeks. The growing medium, rockwool cubes, are made from basalt (rock) heated to 3,000°F and spun into fibers (wool). Benefits of this medium include faster

plant rooting, increased absorption, and reduced water and nutrient usage throughout the crop cycle resulting in environmental benefits, higher yields, and enhanced product quality. Rockwool is shredded at the end of the growing cycle and sent to recycling plants for shredding, sifting and reuse.

Mature plants will be harvested, trimmed, dried, and cured in designated secure areas. The process of harvesting and drying the cannabis takes place in secure drying rooms. 12-16" branches will be cut from mature plants and unwanted leaves will be removed. Branches will be hung in a dark room kept within 60-70 degrees F and humidity levels between 45-55%, with a small fan gently circulating the air. This process averages 5-15 days.

The next step in the production process is curing the cannabis buds. Buds are manicured and separated from the branches, packed loosely in airtight containers, sealed, and stored in secure drying rooms. Containers will be opened several times per day to let the flowers breathe, allowing moister to escape while oxygen is replenished inside the container. This process will continue for 2-3 weeks until the cannabis buds are completely cured.

Cured cannabis will be weighed using an approved, tested, and sealed weighing device (pursuant to Chapter 5 of Division 5 of the California Business and Professions Code and registered with the County Sealer consistent with Chapter 2 of Division 5 of the Business and Professions Code) prior to being packaged for entry into the Track-and-Trace system and sale to a licensed distributor. Packaging and labeling will meet all applicable requirements pursuant to sections 26070, 26120, 26121 of Business and Professions Code as well as any other requirements specified by the California Department of Cannabis Control.

Liquified CO2 will be stored on site and used to supplement the CO2 in the sealed grow rooms. Microbulk tank(s) will be filled remotely, equipped with pressure relief valves, and auto shut off valves. Each grow room will have the required alarms, strobes, and auto shutoff features including automated mechanical exhaust if applicable.

All cannabis waste, i.e., food waste, green waste, landscape and pruning waste, nonhazardous-wood waste, and food-soiled paper waste that is mixed in with food waste, will be placed in a secure waste receptacle or in a secured area on the licensed premises. Physical access to this area will be restricted to the

licensee, employees of the licensee, and the local agency or company providing hauling services. Licensees are not prohibited from using a shared waste receptacle or area with other licensees, provided that the shared waste receptacle or area is secured and access is limited as required. Public access to this area shall be strictly prohibited. To meet the requirements of a waste management plan the applicant will use collection and processing by a locally approved hauler that is either under contract with the city or county, and/or has a permit, license, or some other authorization for the city or county in which it is operating to collect and haul cannabis waste within the city or county.

Water sources utilized during the production process will consist of fresh water from the regional water supplier and recycled water using reverse osmosis and water reclamation implemented with a drip irrigation system. Water recycling is estimated to save 30-50% of water usage.

The facility will comply with all pesticide laws and regulations as enforced by the Department of Pesticide Regulation.

The company will keep and maintain detailed, legible and secure records onsite in a secure area for at least 7 years including but not limited to: licenses, operational plans, environmental protection measures, supporting documentation for data input into the Track-and-Trace system, all UIDs assigned to product in inventory and all unassigned UIDs, financial records, personnel records, employee training records relating to Track-and-Trace system, contracts with other state licensed cannabis businesses, permits, licenses, and other local authorizations, security records, records associated with composting or disposal of cannabis waste, and documentation associated with loss of access to the Track-and-Trace system.

In accordance with the Track-and-Trace system principles, UIDs will accompany the cannabis product through all phases of the growing cycle. At harvest each harvest batch will be assigned a unique harvest batch name which will be associated with the UIDs for each individual plant, or portion thereof, contained in the harvest batch. The finished product will be transferred to a licensed distributor and these operations will be continuously repeated.

A security plan will be implemented to prevent access to the premises by unauthorized personnel and protect the physical safety of employees. This includes, but is not limited to: State licensed security guards on duty 24-hours a

day, 7 days per week; establishing physical barriers to secure perimeter access and all points of entry into the premises (such as locking primary entrances with commercial grade, non-residential door locks, or providing fencing around the grounds, driveway, and any secondary entrances including windows, roofs, or ventilation systems); installing a security alarm system to notify and record incident(s) where physical barriers have been breached; establishing an identification and sign-in/sign-out procedure for authorized personnel, suppliers, distributors, and visitors; maintaining the premises such that visibility and security monitoring of the premises is possible; and establishing procedures for the investigation of suspicious activities to prevent theft or loss of cannabis and cannabis products. This includes but is not limited to: establishing an inventory system to track cannabis material and the personnel responsible for processing it throughout the plant growth cycle; limiting access of personnel within the premises to those areas necessary to complete job duties, and to those timeframes specifically scheduled for completion of job duties; supervising tasks or processes with high potential for diversion; providing designated areas in which personnel may store and access personal items; secure and back up electronic records in a manner that prevents unauthorized access and that ensures the integrity of all records is maintained. All agents, officers, or other persons acting for or employed by the facility will display a laminated or plastic-coated identification badge issued by the licensee at all times while onsite.

The facility will have a complete digital video surveillance system with a minimum camera resolution of 1280 × 720 pixels. The video surveillance system will effectively and clearly record images of the area under surveillance. The video surveillance system will be accessible remotely. Areas that will be recorded on the video surveillance system include, but are not limited to: areas where cannabis is grown or cannabis products are weighed, dried, packed, stored, quarantined, loaded and/or unloaded for transportation, prepared, or moved within the premises; limited-access areas; security rooms; areas containing surveillance-system storage devices, in which case, at least one camera shall record the access points to such an area; and the interior and exterior of all entrances and exits to the premises. The surveillance system will record continuously 24 hours per day and at a minimum of 15 frames per second. All recording and monitoring equipment will be located in secure rooms or areas of the premises in an access-

controlled environment and will be kept on the recording device for a minimum of 90 days.

CONDITIONAL USE PERMIT I.C. PLANNING & DEVELOPMENT SERVICES DEPT. 801 Main Street, El Centro, CA 92243 (760) 482-4236

PROPERTY OWNER'S NAME NxNW, LLC, Christopher D'Avignon, CEO and Executive Chairman	EMAIL ADDRES		
2. MAILING ADDRESS (Street / P O Box, City, State) 7918 El Cajon Blvd., N361, La Mesa, CA	ZIP CODE 91942	PHONE NUMBER 619-933-9819	
3. APPLICANT'S NAME His & Herbs, Inc.	EMAIL ADDRES		
4. MAILING ADDRESS (Street / P O Box, City, State) 8876 La Mesa Blvd., La Mesa, CA	ZIP CODE 91942	PHONE NUMBER 619-821-4131	
4. ENGINEER'S NAME CA. LICENSE N Duggins Construction Inc. 290934		ss sconstruction.com	
5. MAILING ADDRESS (Street / P O Box, City, State) 341 Crown Court, Imperical, CA	ZIP CODE 92251	PHONE NUMBER 760-355-5600	
ASSESSOR'S PARCEL NO. 14-041-007-000 and 014-041-004-001	SIZE OF PROPERT	Y (in acres or square foot)	ZONING (existing) M-1
PROPERTY (site) ADDRESS 2185 Sunrise Drive, Thermal, CA 92274 and 1385 Bel Ai	r Ave., Salton City, 0	CA 92274	
GENERAL LOCATION (i.e. city, town, cross street) Thermal, cross street Cleveland Avenue			
LEGAL DESCRIPTION Lot 12 Block 11 Tract 570 FM 5 3	30 and		
Lot 9 Block 11 Tract 570 FM 5 2	24		
10. DESCRIBE PROPOSED USE OF PROPERTY (list and describe in			
10. DESCRIBE PROPOSED USE OF PROPERTY (list and describe in the list an	cal sewer district sewer	Cannabis Manufacturing lines at streets D)	facility
10. DESCRIBE PROPOSED USE OF PROPERTY (list and describe in property) 11. DESCRIBE CURRENT USE OF PROPERTY	cal sewer district sewer cal water system (CVW automatic sprinkler syst	Cannabis Manufacturing lines at streets D) tem shall be installed throu	facility ghout the building
10. DESCRIBE PROPOSED USE OF PROPERTY (list and describe in 11. DESCRIBE CURRENT USE OF PROPERTY Vacant lot 12. DESCRIBE PROPOSED SEWER SYSTEM Connect to loc 13. DESCRIBE PROPOSED WATER SYSTEM Connect to loc 14. DESCRIBE PROPOSED FIRE PROTECTION SYSTEM An 15. IS PROPOSED USE A BUSINESS? ✓ Yes No	cal sewer district sewer cal water system (CVW automatic sprinkler syst	Cannabis Manufacturing lines at streets D) tem shall be installed through	facility Ighout the building THIS SITE?
10. DESCRIBE PROPOSED USE OF PROPERTY (list and describe in large of the large of	cal sewer district sewer cal water system (CVW automatic sprinkler syst	lines at streets D) tem shall be installed through the shall be installed through the shall be at the shall b	facility Ighout the building THIS SITE?
10. DESCRIBE PROPOSED USE OF PROPERTY (list and describe in 11. DESCRIBE CURRENT USE OF PROPERTY Vacant lot 12. DESCRIBE PROPOSED SEWER SYSTEM Connect to loc 13. DESCRIBE PROPOSED WATER SYSTEM Connect to loc 14. DESCRIBE PROPOSED FIRE PROTECTION SYSTEM An 15. IS PROPOSED USE A BUSINESS? ✓ Yes No 1 / WE THE LEGAL OWNER (S) OF THE ABOVE PROPERTY CERTIFY THAT THE INFORMATION SHOWN OR STATED HEREIN IS TRUE AND CORRECT.	cal sewer district sewer cal water system (CVW automatic sprinkler syst 1F YES, HOW MANY E 5-15	Cannabis Manufacturing lines at streets D) tem shall be installed through	facility Ighout the building THIS SITE?
10. DESCRIBE PROPOSED USE OF PROPERTY (list and describe in large of the large of	cal sewer district sewer cal water system (CVW automatic sprinkler syst	Cannabis Manufacturing lines at streets D) tem shall be installed throughter shall be installed throughter shall be at the stalled throughter shall be at the stalled supposed by the stalled supposed	facility Ighout the building THIS SITE?
10. DESCRIBE PROPOSED USE OF PROPERTY (list and describe in the list and correct to locate to lo	cal sewer district sewer cal water system (CVW automatic sprinkler syst 5-15 A. SITE B. FEE	Cannabis Manufacturing lines at streets D) tem shall be installed throughter shall be installed throughter shall be at the complete of the com	facility Ighout the building THIS SITE?
10. DESCRIBE PROPOSED USE OF PROPERTY (list and describe in the list and connect to locate to locate in the list and list are listed and correct in the list of the list and correct ways, list and correct ways, list and correct in the list and correct in the list and correct. Signature Davignon, CEO and Executive Chairman 3/30/22 Date	cal sewer district sewer cal water system (CVW automatic sprinkler syst 5-15 A. SITE B. FEE C. OTHE	Cannabis Manufacturing lines at streets D) tem shall be installed throughter shall be installed throughter shall be at the complete of the com	facility Ighout the building THIS SITE?
10. DESCRIBE PROPOSED USE OF PROPERTY (list and describe in 11. DESCRIBE CURRENT USE OF PROPERTY Vacant lot 12. DESCRIBE PROPOSED SEWER SYSTEM Connect to lot 13. DESCRIBE PROPOSED WATER SYSTEM Connect to lot 14. DESCRIBE PROPOSED FIRE PROTECTION SYSTEM And 15. IS PROPOSED USE A BUSINESS? Ves	cal sewer district sewer cal water system (CVW automatic sprinkler syst 5-15 A. SITE B. FEE C. OTHE	lines at streets D) tem shall be installed through the state of the shall be installed through the state of t	reghout the building THIS SITE?
10. DESCRIBE PROPOSED USE OF PROPERTY (list and describe in 11. DESCRIBE CURRENT USE OF PROPERTY Vacant lot 12. DESCRIBE PROPOSED SEWER SYSTEM Connect to lot 13. DESCRIBE PROPOSED WATER SYSTEM Connect to lot 14. DESCRIBE PROPOSED FIRE PROTECTION SYSTEM And 15. IS PROPOSED USE A BUSINESS? ✓ Yes No I / WE THE LEGAL OWNER (S) OF THE ABOVE PROPERTY CERTIFY THAT THE INFORMATION SHOWN OR STATED HEREIN IS TRUE AND CORRECT WANW, LLC, Christopher D'Avignon, CEO and Executive Chairmen 3/30/22 Print Name Date Signature Print Name Date	cal sewer district sewer cal water system (CVW automatic sprinkler syst 5-15 A. SITE B. FEE C. OTHE	Cannabis Manufacturing lines at streets D) tem shall be installed throughter shall be installed throughter shall be at the complete of the com	rghout the building THIS SITE?
11. DESCRIBE CURRENT USE OF PROPERTY 12. DESCRIBE PROPOSED SEWER SYSTEM 13. DESCRIBE PROPOSED WATER SYSTEM 14. DESCRIBE PROPOSED FIRE PROTECTION SYSTEM And 15. IS PROPOSED USE A BUSINESS? 16. Yes No 17. WE THE LEGAL OWNER (S) OF THE ABOVE PROPERTY CERTIFY THAT THE INFORMATION SHOWN OR STATED HEREIN IS TRUE AND CORRECT. NXNW, LLC, Christopher D'Avignon, CEO and Executive Chairman 3/30/22 Print Name Date Signature Print Name Date	cal sewer district sewer cal water system (CVW automatic sprinkler system 5-15 A. SITE B. FEE C. OTHE D. OTHE	Cannabis Manufacturing lines at streets D) tem shall be installed through the state of the st	rghout the building THIS SITE?
11. DESCRIBE CURRENT USE OF PROPERTY 12. DESCRIBE PROPOSED SEWER SYSTEM 13. DESCRIBE PROPOSED WATER SYSTEM 14. DESCRIBE PROPOSED WATER SYSTEM 15. IS PROPOSED USE A BUSINESS? Yes	cal sewer district sewer cal water system (CVW automatic sprinkler syst 1F YES, HOW MANY E 5-15 A. SITE B. FEE C. OTHE D. OTHE	lines at streets D) tem shall be installed throughtern shall b	facility Ighout the building THIS SITE?

HIS & HERBS, INC. PROJECT DESCRIPTION MANUFACTURING

2185 Sunrise Drive, Thermal, CA 92274



The 26,250 sq. ft. Cannabis Production facility located at 2185 Sunrise Drive, Thermal, CA 92274, will be a fully integrated operation consisting of a 20-30' building shell on a foundation, with primary metal columns located on the east and west sides of the floor plan. The building will be centered on the lot to allow room around the perimeter for equipment and emergency access. The parking and retention basin (if required) will be located at 1385 Bel Air Avenue adjacent to the property by recording reciprocal agreements. Solar panels will be utilized in covered parking and rooftop applications to offset power consumption and provide shade for employee vehicles.

Licensee will operate under the following California Department of Cannabis Control license: Manufacturing – Type 6 Non-Volatile Solvent Manufacturing or Mechanical Extraction. Manufacturing activities may include extraction and edibles production. The process will use ice, water, heat and pressure to create extracts. No chemicals, cutting agents, thickening agents, distillate, or other outside ingredients are used in the production process

The facility will include shared office space for security, accounting, Track-and-Trace monitoring, and supply storage. Shared staff facilities and common areas will include kitchen, shower facilities, and lockers. The design incorporates workflow and lean manufacturing principles to maximize efficiencies, while also minimizing the possibility of cross-contamination between areas.

All cannabis waste produced during the manufacturing process will be placed in a secure waste receptacle or in a secured area on the licensed premises. Physical access to this area will be restricted to the licensee, employees of the licensee, and the local agency or company providing hauling services. Licensees are not prohibited from using a shared waste receptacle or area with other licensees, provided that the shared waste receptacle or area is secured and access is limited as required. Public access to this area shall be strictly prohibited. To meet the requirements of a waste management plan the applicant will use collection and processing by a locally approved hauler that is either under contract with the

city or county, and/or has a permit, license, or some other authorization for the city or county in which it is operating to collect and haul cannabis waste within the city or county.

The company will keep and maintain detailed, legible and secure records onsite in a secure area for at least 7 years including but not limited to: licenses, operational plans, environmental protection measures, supporting documentation for data input into the Track-and-Trace system, all UIDs assigned to product in inventory and all unassigned UIDs, financial records, personnel records, employee training records relating to Track-and-Trace system, contracts with other state licensed cannabis businesses, permits, licenses, and other local authorizations, security records, records associated with composting or disposal of cannabis waste, and documentation associated with loss of access to the Track-and-Trace system. In accordance with the Track-and-Trace system principles, UIDs will accompany the cannabis product through all operational phases. The finished product will be transferred to a licensed distributor.

A security plan will be implemented to prevent access to the premises by unauthorized personnel and protect the physical safety of employees. This includes, but is not limited to: State licensed security guards on duty 24-hours a day, 7 days per week; establishing physical barriers to secure perimeter access and all points of entry into the premises (such as locking primary entrances with commercial grade, non-residential door locks, or providing fencing around the grounds, driveway, and any secondary entrances including windows, roofs, or ventilation systems); installing a security alarm system to notify and record incident(s) where physical barriers have been breached; establishing an identification and sign-in/sign-out procedure for authorized personnel, suppliers, distributors, and visitors; maintaining the premises such that visibility and security monitoring of the premises is possible; and establishing procedures for the investigation of suspicious activities to prevent theft or loss of cannabis and cannabis products during the manufacturing process. This includes but is not limited to: establishing an inventory system to track cannabis material and the personnel responsible for processing during the manufacturing process; limiting access of personnel within the premises to those areas necessary to complete job duties, and to those time-frames specifically scheduled for completion of job duties; supervising tasks or processes with high potential for diversion; providing

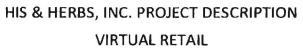
designated areas in which personnel may store and access personal items; secure and back up electronic records in a manner that prevents unauthorized access and that ensures the integrity of all records is maintained. All agents, officers, or other persons acting for or employed by the facility will display a laminated or plastic-coated identification badge issued by the licensee at all times while onsite.

The facility will have a complete digital video surveillance system with a minimum camera resolution of 1280 × 720 pixels. The video surveillance system will effectively and clearly record images of the area under surveillance. The video surveillance system will be accessible remotely. Areas that will be recorded on the video surveillance system include, but are not limited to: areas where cannabis is grown or cannabis products are weighed, dried, packed, stored, quarantined, loaded and/or unloaded for transportation, prepared, or moved within the premises; limited-access areas; security rooms; areas containing surveillance-system storage devices, in which case, at least one camera shall record the access points to such an area; and the interior and exterior of all entrances and exits to the premises. The surveillance system will record continuously 24 hours per day and at a minimum of 15 frames per second. All recording and monitoring equipment will be located in secure rooms or areas of the premises in an access-controlled environment and will be kept on the recording device for a minimum of 90 days.

CONDITIONAL USE PERMIT I.C. PLANNING & DEVELOPMENT SERVICES DEPT. 801 Main Street. FL Centro. CA 92243 (760) 482-4236

801 Main Street, El Centro, CA 92243 (760) 482-4236

MUST COMPLETE ALL NUMBERED (black) SPACES - Please type or print PROPERTY OWNER'S NAME **EMAIL ADDRESS** NxNW, LLC, Christopher D'Avignon, CEO and Executive Chairman cd@1790group.com MAILING ADDRESS (Street / P O Box, City, State) ZIP CODE PHONE NUMBER 7918 El Cajon Blvd., N361, La Mesa, CA 91942 619-933-9819 APPLICANT'S NAME **EMAIL ADDRESS** His & Herbs, Inc. at@hisandherbs.com MAILING ADDRESS (Street / P O Box, City, State) ZIP CODE PHONE NUMBER 8876 La Mesa Blvd., La Mesa, CA 91942 619-821-4131 ENGINEER'S NAME CA. LICENSE NO. EMAIL ADDRESS 290934 greg@dugginsconstruction.com Duggins Construction Inc. MAILING ADDRESS (Street / P O Box, City, State) PHONE NUMBER ZIP CODE 341 Crown Court, Imperical, CA 92251 760-355-5600 ZONING (existing) ASSESSOR'S PARCEL NO SIZE OF PROPERTY (in acres or square foot) -041-007-000 and 014-041-004-001 1.09 acres PROPERTY (site) ADDRESS and 1385 Bel Air Ave., Salton City, CA 92274 185 Sunrise Drive, Thermal, CA 92274 GENERAL LOCATION (i.e. city, town, cross street) Thermal, cross street Cleveland Avenue LEGAL DESCRIPTION Lot 12 Block 11 Tract 570 FM 5 30 Lot 9 Block 11 Tract 570 FM 5 24 PLEASE PROVIDE CLEAR & CONCISE INFORMATION (ATTACH SEPARATE SHEET IF NEEDED) 10. DESCRIBE PROPOSED USE OF PROPERTY (list and describe in detail) Commercial Cannabis Virtual Retail facility DESCRIBE CURRENT USE OF PROPERTY Vacant lot DESCRIBE PROPOSED SEWER SYSTEM Connect to local sewer district sewer lines at streets DESCRIBE PROPOSED WATER SYSTEM Connect to local water system (CVWD) DESCRIBE PROPOSED FIRE PROTECTION SYSTEM An automatic sprinkler system shall be installed throughout the building IS PROPOSED USE A BUSINESS? IF YES HOW MANY EMPLOYEES WILL BE AT THIS SITE? ✓ Yes □ No I / WE THE LEGAL OWNER (S) OF THE ABOVE PROPERTY CERTIFY THAT THE INFORMATION SHOWN OR STATED HEREIN REQUIRED SUPPORT DOCUMENTS IS TRUE AND CORRECT SITE PLAN NxNW, LLC, Christonia er D'Avignon, CEO and Executive Chairman 3/30/22 FEE OTHER C OTHER Print Name Date Signature APPLICATION RECEIVED BY. THEFT DEPT SHAPARON APPLICATION DEEMED COMPLETE BY APPLICATION REJECTED BY 22-0013 TENTATIVE HEARING BY-CASE [] APPROVED FINAL ACTION



APICAR 2022

METERS CREWY

FLANNING & SERVICES MENT SERVICES

2185 Sunrise Drive, Thermal, CA 92274

The 26,250 sq. ft. Cannabis Production facility located at 2185 Sunrise Drive, Thermal, CA 92274, will be a fully integrated operation consisting of a 20-30' building shell on a foundation, with primary metal columns located on the east and west sides of the floor plan. The building will be centered on the lot to allow room around the perimeter for equipment and emergency access. The parking and retention basin (if required) will be located at 1385 Bel Air Avenue adjacent to the property by recording reciprocal agreements. Solar panels will be utilized in covered parking and rooftop applications to offset power consumption and provide shade for employee vehicles.

Licensee will operate under the following California Department of Cannabis Control license: Virtual Retail – Type 9 Non-Storefront Retailer (Delivery Only). A non-storefront retailer sells cannabis goods to customers only through delivery. Point of sale (POS) software, inventory management, and mobile solutions for cannabis dispensaries will be implemented to manage product sales and assure compliance with federal and state regulations.

The POS will streamline sales, collect payment, track inventory, and maintain accurate tax records. These tools will be used by employees, managers, and owners to complete each transaction and to perform back-office tasks, as well as integrating dispensary inventory with online menu websites. The system will track the GPS location of each driver and smart order assignment will suggest the best driver to deliver within the customized time frame. All transactions are reported to the Track and Trace system.

Cannabis will only be transported inside of a vehicle or trailer in which the cannabis product is not visible or identifiable from outside of the vehicle or trailer and locked in a fully enclosed box, container, or cage that is secured to the inside of the vehicle or trailer. Approved transport drivers will only travel between licensees shipping or receiving cannabis goods and the facility when engaged in the transportation of cannabis goods. Our drivers may transport multiple shipments of cannabis goods at once but will not deviate from the established travel route and applicable times, except for necessary rest, fuel, or required

vehicle repair stops. Any stop, whether necessary or unnecessary will be documented on the Driver Manifest. Predetermined GPS routes will be established for each delivery vehicle prior to departure. The GPS movement will be recorded and transmitted via the vehicle alarm system. If no built in GPS recording system exists, then location of delivery employees will be required via text or phone to the licensed facility every 30 minutes while the driver is conducting deliveries. While left unattended, all transport vehicles and trailers will be locked and secured. Drivers will verify that the cannabis goods being taken into possession, whether intended for distribution or receiving from another licensee's transport vehicle, are as described and accurately reflected in the Shipping / Transfer manifest. No person under the age of 21 years old will be in a commercial vehicle or trailer transporting cannabis goods and only an employee of His & Herbs or authorized security personnel will be allowed in a vehicle while transporting cannabis goods.

The facility will include shared office space for security, accounting, Track-and-Trace monitoring, and supply storage. Shared staff facilities and common areas will include kitchen, shower facilities, and lockers. The design incorporates workflow and lean manufacturing principles to maximize efficiencies.

All cannabis waste generated during the Virtual Retail process will be placed in a secure waste receptacle or in a secured area on the licensed premises. Physical access to this area will be restricted to the licensee, employees of the licensee, and the local agency or company providing hauling services. Licensees are not prohibited from using a shared waste receptacle or area with other licensees, provided that the shared waste receptacle or area is secured and access is limited as required. Public access to this area shall be strictly prohibited. To meet the requirements of a waste management plan the applicant will use collection and processing by a locally approved hauler that is either under contract with the city or county, and/or has a permit, license, or some other authorization for the city or county in which it is operating to collect and haul cannabis waste within the city or county.

The company will keep and maintain detailed, legible and secure records onsite in a secure area for at least 7 years including but not limited to: licenses, operational plans, environmental protection measures, supporting documentation for data input into the Track-and-Trace system, all UIDs assigned to product in inventory

and all unassigned UIDs, financial records, personnel records, employee training records relating to Track-and-Trace system, contracts with other state licensed cannabis businesses, permits, licenses, and other local authorizations, security records, records associated with composting or disposal of cannabis waste, and documentation associated with loss of access to the Track-and-Trace system. In accordance with the Track-and-Trace system principles, UIDs will accompany the cannabis product through all operation and retail phases.

A security plan will be implemented to prevent access to the premises by unauthorized personnel and protect the physical safety of employees. This includes, but is not limited to: State licensed security guards on duty 24-hours a day, 7 days per week; establishing physical barriers to secure perimeter access and all points of entry into the premises (such as locking primary entrances with commercial grade, non-residential door locks, or providing fencing around the grounds, driveway, and any secondary entrances including windows, roofs, or ventilation systems); installing a security alarm system to notify and record incident(s) where physical barriers have been breached; establishing an identification and sign-in/sign-out procedure for authorized personnel, suppliers, distributors, and visitors; maintaining the premises such that visibility and security monitoring of the premises is possible; and establishing procedures for the investigation of suspicious activities to prevent theft or loss of cannabis and cannabis products. This includes but is not limited to: establishing an inventory system to track cannabis material and the personnel responsible for processing it throughout all operational and retail processes; limiting access of personnel within the premises to those areas necessary to complete job duties, and to those time-frames specifically scheduled for completion of job duties; supervising tasks or processes with high potential for diversion (including the loading and unloading of cannabis transportation vehicles); providing designated areas in which personnel may store and access personal items; secure and back up electronic records in a manner that prevents unauthorized access and that ensures the integrity of all records is maintained. All agents, officers, or other persons acting for or employed by the facility will display a laminated or plastic-coated identification badge issued by the licensee at all times while onsite.

The facility will have a complete digital video surveillance system with a minimum camera resolution of 1280 × 720 pixels. The video surveillance system will

effectively and clearly record images of the area under surveillance. The video surveillance system will be accessible remotely. Areas that will be recorded on the video surveillance system include, but are not limited to: areas where cannabis is grown or cannabis products are weighed, dried, packed, stored, quarantined, loaded and/or unloaded for transportation, prepared, or moved within the premises; limited-access areas; security rooms; areas containing surveillance-system storage devices, in which case, at least one camera shall record the access points to such an area; and the interior and exterior of all entrances and exits to the premises. The surveillance system will record continuously 24 hours per day and at a minimum of 15 frames per second. All recording and monitoring equipment will be located in secure rooms or areas of the premises in an access-controlled environment and will be kept on the recording device for a minimum of 90 days.

CONDITIONAL USE PERMIT I.C. PLANNING & DEVELOPMENT SERVICES DEPT. 801 Main Street, El Centro, CA 92243 (760) 482-4236

PROPERTY OWNER'S NAME NxNW, LLC, Christopher D'Avignon, CEO and Executive Chairn	man		DDRESS 90group.c	om		
2. MAILING ADDRESS (Street / P O Box, City, State) 7918 El Cajon Blvd., N361, La Mesa, CA		ZIP COD 91942		PHONE NUMBE 619-933-9819	R	
3. APPLICANT'S NAME His & Herbs, Inc.			DDRESS andherbs.	com		
4. MAILING ADDRESS (Street / P O Box. City, State) 8876 La Mesa Blvd., La Mesa, CA		ZIP COD 91942	E	PHONE NUMBE 619-821-4131	R	
4. ENGINEER'S NAME CA. LICEN Duggins Construction Inc. 290934			DDRESS lugginsco	nstruction.com		
5. MAILING ADDRESS (Street / P O Box, City, State) 341 Crown Court, Imperical, CA		ZIP COD 92251	ÞΕ	760-355-5600	R	
ASSESSOR'S PARCEL NO. 4-041-007-000 and 014-041-004-001		e of pro acres	OPERTY (in	acres or square foot)	ZONING (ex M-1	sting)
PROPERTY (site) ADDRESS 185 Sunrise Drive, Thermal, CA 92274 and 1385 B	Bel Air Ave.	, Salton	City, CA 9	2274		
GENERAL LOCATION (i.e. city, town, cross street) Thermal, cross street Cleveland Avenue						
LEGAL DESCRIPTION Lot 12 Block 11 Tract 570 FI	M 5 30 an	d				
Lot 9 Block 11 Tract 570 FM	VI 5 24					- in
10. DESCRIBE PROPOSED USE OF PROPERTY (list and desc	scribe in detail)					
11. DESCRIBE CURRENT USE OF PROPERTY Vacant 12. DESCRIBE PROPOSED SEWER SYSTEM Connect	lot to local sew	Comme	sewer lines	abis Distribution fa	acility	ng
DESCRIBE PROPOSED USE OF PROPERTY (list and described by the connect of the	lot t to local sew t to local wate	Comme ver district er system atic sprink	sewer lines (CVWD) ler system s	abis Distribution fa	acility bughout the build	ng
10. DESCRIBE PROPOSED USE OF PROPERTY (list and described by the connect of the	lot t to local sew t to local wate An automa	Comme ver district er system atic sprink	sewer lines (CVWD) ler system s	at streets hall be installed thro	oughout the build	ng
10. DESCRIBE PROPOSED USE OF PROPERTY (list and described by the connect of the	lot t to local sew t to local wate An automa	Comme ver district er system atic sprink	sewer lines (CVWD) ler system s MANY EMPL	at streets hall be installed thro	oughout the build	ng
10. DESCRIBE PROPOSED USE OF PROPERTY (list and described in the list and correct in the list and lis	lot t to local sew t to local wate An automa	ver district er system atic sprink	sewer lines (CVWD) ler system s	at streets hall be installed thro	oughout the build	ng
10. DESCRIBE PROPOSED USE OF PROPERTY (list and described in the property of the test of the property of the property of the test of the property	lot t to local sew t to local wate An automa	rer district er system atic sprink S, HOW M	sewer lines (CVWD) ler system s MANY EMPL SITE PLAI FEE OTHER	at streets hall be installed thro	oughout the build	ng
11. DESCRIBE CURRENT USE OF PROPERTY (list and described in the list and correct in the list and	lot t to local sew t to local wate An automa	rer district er system atic sprink S, HOW M	sewer lines (CVWD) ler system s MANY EMPL SITE PLAI	at streets hall be installed thro	oughout the build	ng
11. DESCRIBE CURRENT USE OF PROPERTY Vacant 12. DESCRIBE PROPOSED SEWER SYSTEM Connect 13. DESCRIBE PROPOSED WATER SYSTEM Connect 14. DESCRIBE PROPOSED FIRE PROTECTION SYSTEM 15. IS PROPOSED USE A BUSINESS? Yes No 1 / WE THE LEGAL OWNER (S) OF THE ABOVE PROPERTY CERTIFY THAT THE INFORMATION SHOWN OR STATED HEREIN IS TRUE AND CORRECT NXNW, LLC, Christopher D'Avignos, CEO and Executive Chairman 3/30/22 Print May Describe D'Avignos, CEO and Executive Chairman 3/30/22	lot t to local sew t to local wate An automa	rer district er system atic sprink S, HOW M	sewer lines (CVWD) ler system s MANY EMPL SITE PLAI FEE OTHER	at streets hall be installed thro	oughout the build	ng
11. DESCRIBE CURRENT USE OF PROPERTY (list and described in the last of the la	lot to local sew to local wate An automa IF YES 5-15	rer district er system atic sprink S, HOW M	sewer lines (CVWD) ler system s MANY EMPL SITE PLAI FEE OTHER	at streets hall be installed through the content of the content o	oughout the building THIS SITE?	ng
11. DESCRIBE CURRENT USE OF PROPERTY (list and described by the connect of the co	lot to local sew to local wate An automa IF YE: 5-15	comme ver district er system atic sprink A. B. C. D.	sewer lines (CVWD) ler system s MANY EMPL SITE PLAI FEE OTHER	at streets hall be installed thro OYEES WILL BE A	bughout the building THIS SITE?	
11. DESCRIBE CURRENT USE OF PROPERTY Vacant 12. DESCRIBE PROPOSED SEWER SYSTEM Connect 13. DESCRIBE PROPOSED WATER SYSTEM Connect 14. DESCRIBE PROPOSED FIRE PROTECTION SYSTEM 15. IS PROPOSED USE A BUSINESS? Yes No 1 / WE THE LEGAL OWNER (S) OF THE ABOVE PROPERTY CERTIFY THAT THE INFORMATION SHOWN OR STATED HEREIN IS TRUE AND CORRECT Nanw, LLC, Christopher D'Avignon, CEO and Executive Chairman 3/30/22 Print Name Date Signature APPLICATION RECEIVED BY:	lot to local sew to local wate An automa IF YES 5-15	comme ver district er system atic sprink S, HOW M A, B, C, D,	sewer lines (CVWD) ler system s MANY EMPL SITE PLAI FEE OTHER	at streets hall be installed thro OYEES WILL BE A	bughout the building TTHIS SITE?	P #
11. DESCRIBE CURRENT USE OF PROPERTY Vacant 12. DESCRIBE PROPOSED SEWER SYSTEM Connect 13. DESCRIBE PROPOSED WATER SYSTEM Connect 14. DESCRIBE PROPOSED FIRE PROTECTION SYSTEM 15. IS PROPOSED USE A BUSINESS? Yes	lot to local sew to local wate An automa IF YE: 5-15	Comme ver district er system atic sprink S, HOW M B. C. D.	sewer lines (CVWD) ler system s MANY EMPL SITE PLAI FEE OTHER	at streets hall be installed thro OYEES WILL BE A	bughout the building THIS SITE?	P #



HIS & HERBS, INC. PROJECT DESCRIPTION DISTRIBUTION

2185 Sunrise Drive, Thermal, CA 92274

The 26,250 sq. ft. Cannabis Production facility located at 2185 Sunrise Drive, Thermal, CA 92274, will be a fully integrated operation consisting of a 20-30' building shell on a foundation, with primary metal columns located on the east and west sides of the floor plan. The building will be centered on the lot to allow room around the perimeter for equipment and emergency access. The parking and retention basin (if required) will be located at 1385 Bel Air Avenue adjacent to the property by recording reciprocal agreements. Solar panels will be utilized in covered parking and rooftop applications to offset power consumption and provide shade for employee vehicles.

Licensee will operate under the following California Department of Cannabis Control license: Distribution – Type 11 Distributor. Cannabis and cannabis products will be moved between cultivation, manufacturing or distribution premises; finished cannabis goods will be moved to retail premises; storage services will be provided to other licensees; and testing of cannabis goods will be arranged

His & Herbs, Inc. will only receive from, or ship to, other licensed entities approved to transport, sell, or distribute cannabis products. All items will be received or shipped on an appointment basis and must have a Shipping / Transfer Manifest presented. All incoming materials (raw materials, packaging materials, and retail packaged products) must be properly labeled and match the Shipping / Transfer Manifest. All items inspected and approved to be received will be transferred into a secured specific area in the facility, tagged, documented in the Receiving Log, and placed on Hold until completion of Quality Assurance Review. All transactions will be entered into the inventory database in real-time and entered into the Track and Trace system. All products will be stored using a numerical bay/bin/slot inventory approach, where each UID and Batch number is assigned a specific bay/bin/slot within the storage area providing full traceability back to the supplier and the originating plant and seed. A licensed laboratory will perform sampling and compliance testing prior to issuance of a Certificate of Analysis (COA). The UID/Batch associated with the COA will either be released for distribution or scheduled for destruction; depending on whether the item passes compliance

testing and the Quality Assurance Review procedure. All cannabis products will be fully packaged and labeled prior to filling customer orders and all items transported will be inspected and approved to be used for distribution.

Cannabis will only be transported inside of a vehicle or trailer in which the cannabis product is not visible or identifiable from outside of the vehicle or trailer and locked in a fully enclosed box, container, or cage that is secured to the inside of the vehicle or trailer. Approved transport drivers will only travel between licensees shipping or receiving cannabis goods and the facility when engaged in the transportation of cannabis goods. Our drivers may transport multiple shipments of cannabis goods at once but will not deviate from the established travel route and applicable times, except for necessary rest, fuel, or required vehicle repair stops. Any stop, whether necessary or unnecessary will be documented on the Driver Manifest. Predetermined GPS routes will be established for each delivery vehicle prior to departure. The GPS movement will be recorded and transmitted via the vehicle alarm system. If no built in GPS recording system exists, then location of delivery employees will be required via text or phone to the licensed facility every 30 minutes while the driver is conducting deliveries. While left unattended, all transport vehicles and trailers will be locked and secured. Drivers will verify that the cannabis goods being taken into possession, whether intended for distribution or receiving from another licensee's transport vehicle, are as described and accurately reflected in the Shipping / Transfer manifest. No person under the age of 21 years old will be in a commercial vehicle or trailer transporting cannabis goods and only an employee of His & Herbs or authorized security personnel will be allowed in a vehicle while transporting cannabis goods.

The facility will include shared office space for security, accounting, Track-and-Trace monitoring, and supply storage. Shared staff facilities and common areas will include kitchen, shower facilities, and lockers. The design incorporates workflow and lean manufacturing principles to maximize efficiencies.

All cannabis waste generated during the Distribution process will be placed in a secure waste receptacle or in a secured area on the licensed premises. Physical access to this area will be restricted to the licensee, employees of the licensee, and the local agency or company providing hauling services. Licensees are not prohibited from using a shared waste receptacle or area with other licensees, provided that the shared waste receptacle or area is secured and access is limited

as required. Public access to this area shall be strictly prohibited. To meet the requirements of a waste management plan the applicant will use collection and processing by a locally approved hauler that is either under contract with the city or county, and/or has a permit, license, or some other authorization for the city or county in which it is operating to collect and haul cannabis waste within the city or county.

The company will keep and maintain detailed, legible and secure records onsite in a secure area for at least 7 years including but not limited to: licenses, operational plans, environmental protection measures, supporting documentation for data input into the Track-and-Trace system, all UIDs assigned to product in inventory and all unassigned UIDs, financial records, personnel records, employee training records relating to Track-and-Trace system, contracts with other state licensed cannabis businesses, permits, licenses, and other local authorizations, security records, records associated with composting or disposal of cannabis waste, and documentation associated with loss of access to the Track-and-Trace system. In accordance with the Track-and-Trace system principles, UIDs will accompany the cannabis product through all phases of operations.

A security plan will be implemented to prevent access to the premises by unauthorized personnel and protect the physical safety of employees. This includes, but is not limited to: State licensed security guards on duty 24-hours a day, 7 days per week; establishing physical barriers to secure perimeter access and all points of entry into the premises (such as locking primary entrances with commercial grade, non-residential door locks, or providing fencing around the grounds, driveway, and any secondary entrances including windows, roofs, or ventilation systems); installing a security alarm system to notify and record incident(s) where physical barriers have been breached; establishing an identification and sign-in/sign-out procedure for authorized personnel, suppliers, distributors, and visitors; maintaining the premises such that visibility and security monitoring of the premises is possible; and establishing procedures for the investigation of suspicious activities to prevent theft or loss of cannabis and cannabis products. This includes but is not limited to: establishing an inventory system to track cannabis material and the personnel responsible for processing it throughout the plant growth cycle and manufacturing process; limiting access of personnel within the premises to those areas necessary to complete job duties,

and to those time-frames specifically scheduled for completion of job duties; supervising tasks or processes with high potential for diversion (including the loading and unloading of cannabis transportation vehicles); providing designated areas in which personnel may store and access personal items; secure and back up electronic records in a manner that prevents unauthorized access and that ensures the integrity of all records is maintained. All agents, officers, or other persons acting for or employed by the facility will display a laminated or plastic-coated identification badge issued by the licensee at all times while onsite.

The facility will have a complete digital video surveillance system with a minimum camera resolution of 1280 × 720 pixels. The video surveillance system will effectively and clearly record images of the area under surveillance. The video surveillance system will be accessible remotely. Areas that will be recorded on the video surveillance system include, but are not limited to: areas where cannabis is grown or cannabis products are weighed, dried, packed, stored, quarantined, loaded and/or unloaded for transportation, prepared, or moved within the premises; limited-access areas; security rooms; areas containing surveillance-system storage devices, in which case, at least one camera shall record the access points to such an area; and the interior and exterior of all entrances and exits to the premises. The surveillance system will record continuously 24 hours per day and at a minimum of 15 frames per second. All recording and monitoring equipment will be located in secure rooms or areas of the premises in an access-controlled environment and will be kept on the recording device for a minimum of 90 days.